



2020 World Population and Housing Census Programme

Srdjan Mrkic
United Nations Statistics Division



Overview of 2020 World Programme

- Resolution on 2020 World Piopulation and Housing Censuses
 Programme was endorsed by ECOSOC on June 2015
 - Urges each member state to conduct at least one population and housing censuses in the period 2015-2024
 - Based on international recommendations
 - Advance planning
 - Cost efficiency
 - Coverage
 - Timely dissemination
 - Underscores the need for quality standards and assurance and compliance with the Fundamental Principles of Official Statistics



Methodological Framework

Principles and Recommendations Rev3 (2015)

Handbook on Census Management Rev2 (2016)

Technical Report on Post Enumerati on Survey (2010) Handbook
on
Measuring
Internatio
nal
Migration
through
Censuses

(2017)

New

Guidelines
on Use of
Electronic
Data
Collection
Technologie
s in
Censuses
(2018)

New

DRAFT
Handbook
on Census
Editing rev2
(2019)

Handbook on GIS to support Census Activities (2009)

 \cap

Handbook on Measuring Economic Activity (2010)

will be revised for recent developments



Regional Training Workshops

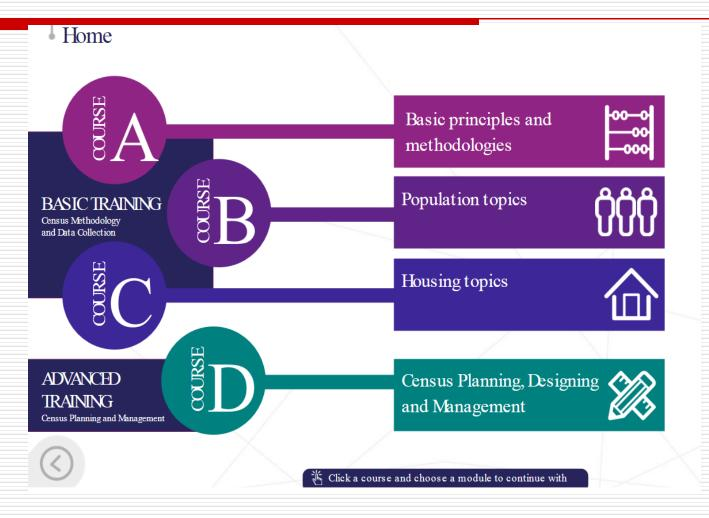
- ☐ Global Technical Meeting on the Use of Electronic Data Collection

 Technologies in 2016 39 census and GIS experts from 17 countries and international organizations
- □ Regional Workshops on <u>International Standards and Contemporary</u> <u>Technologies</u>
 - Three workshops for African Countries in 2017- 86 census managers/experts from 25 countries and international organizations
 - Three Workshops for Asian Countries in 2018- 84 census managers/experts from 31 countries and international organizations
- ☐ Five Regional Workshops on the Use of Electronic Data Collection

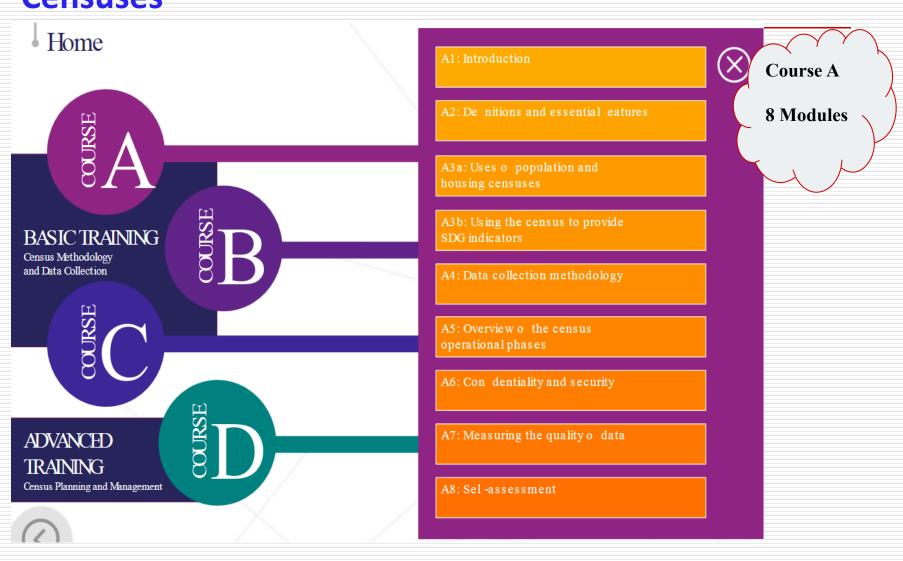
 Technologies in ECA, ECE, ECLAC, ESCAP and ESCWA 179

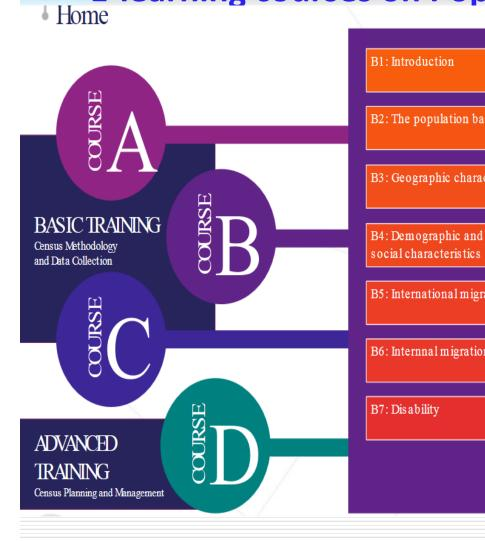
 experts from 87 countries and international organizations

Censuses



Censuses





B1: Introduction

B8: Educational characteristics

(X)

B2: The population base

B9: Economic characteristics

B3: Geographic characteristics

B10: Agriculture

B11: Fertility and mortality

B5: International migration

B12: Household and amily characteristics

B6: Internnal migration

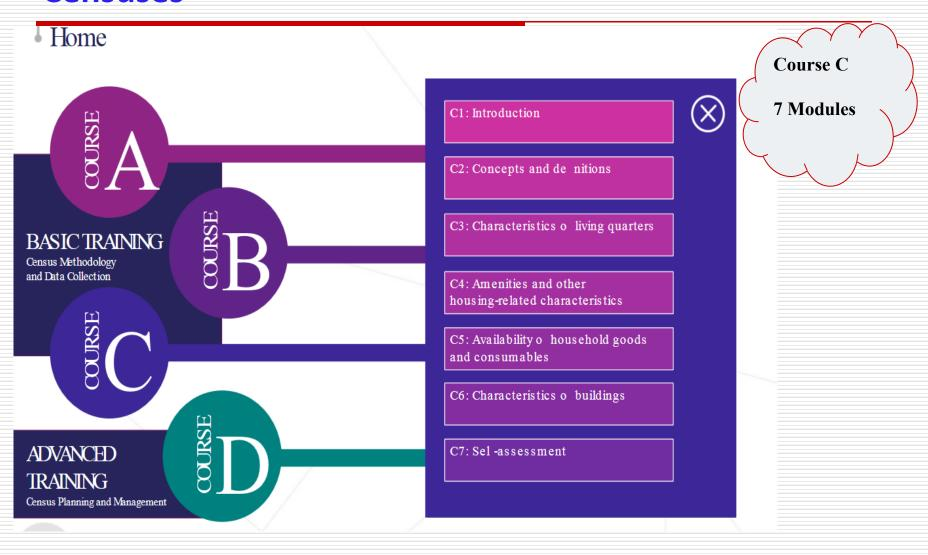
B13: Quiz


B7: Disability

Course B

13 Modules

Censuses





D1: Introduction

D2: Planning and preparation

Course D Advanced

8 Modules

D3: Questionnaire design

D4: Mapping and the use o geospatial data

D5: Field operations (Data collection)

D6: Data processing

D7: Analysis, data quality and dissemination

D8: Evaluation, archiving and documentation