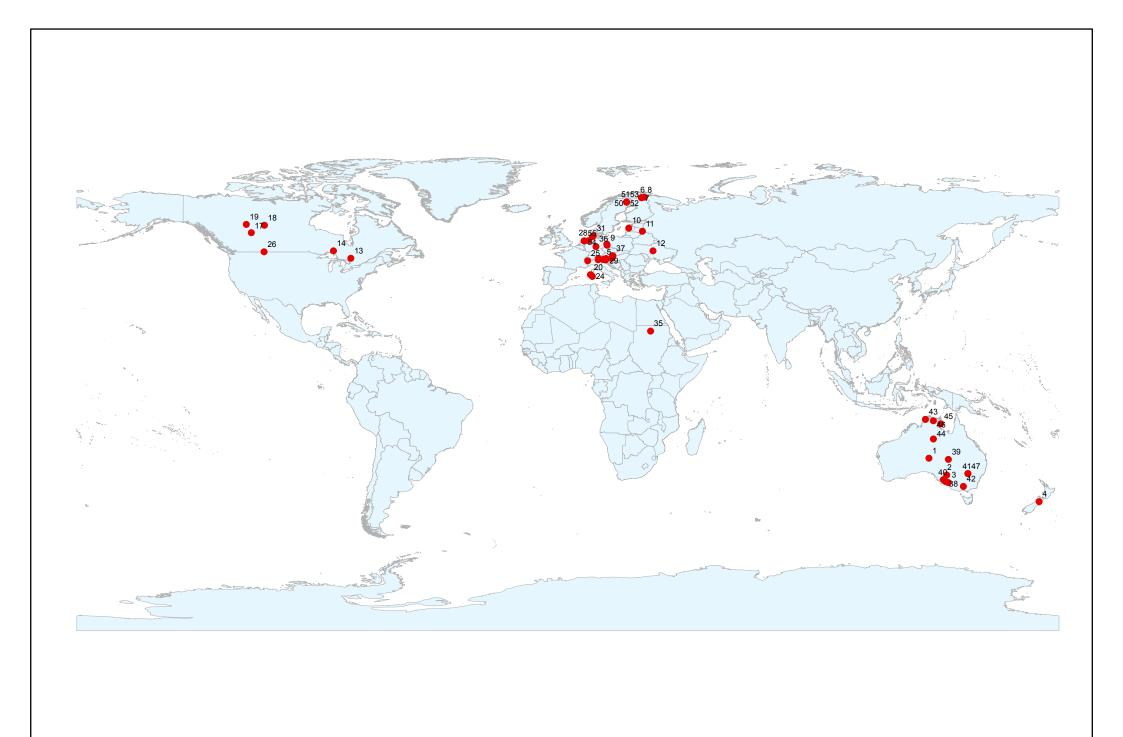


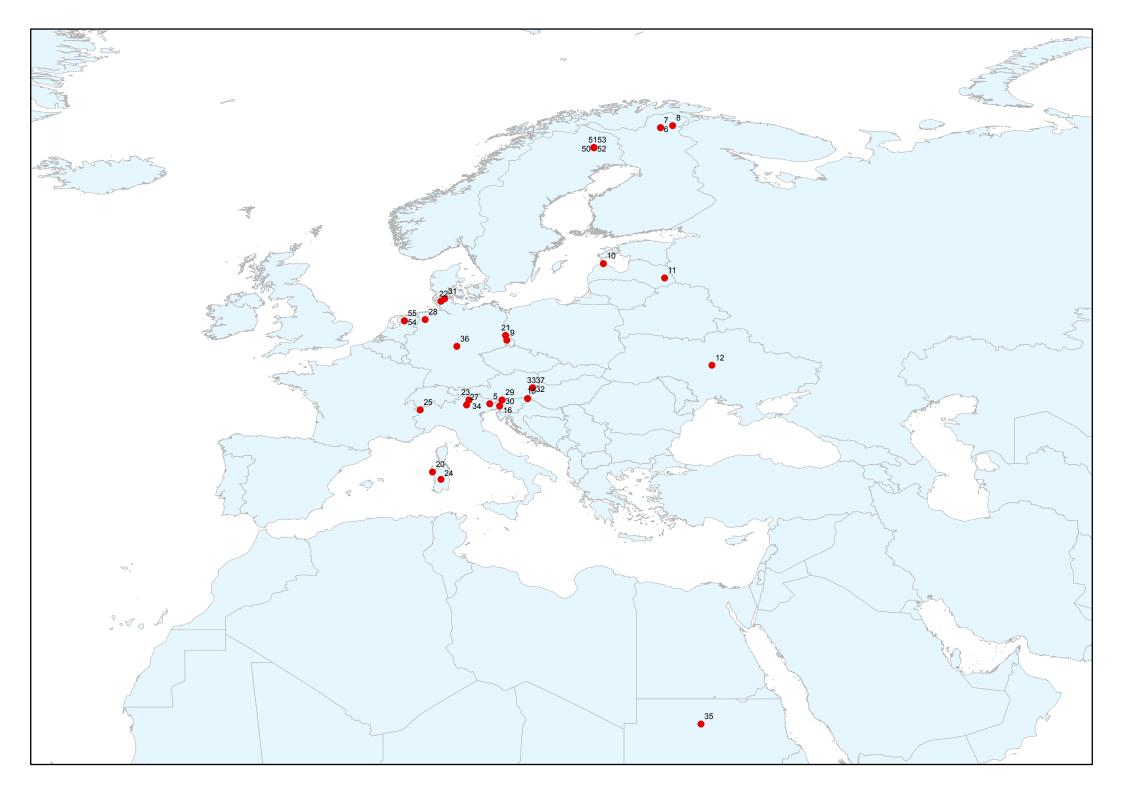
## United Nations Group of Experts on Geographical Names

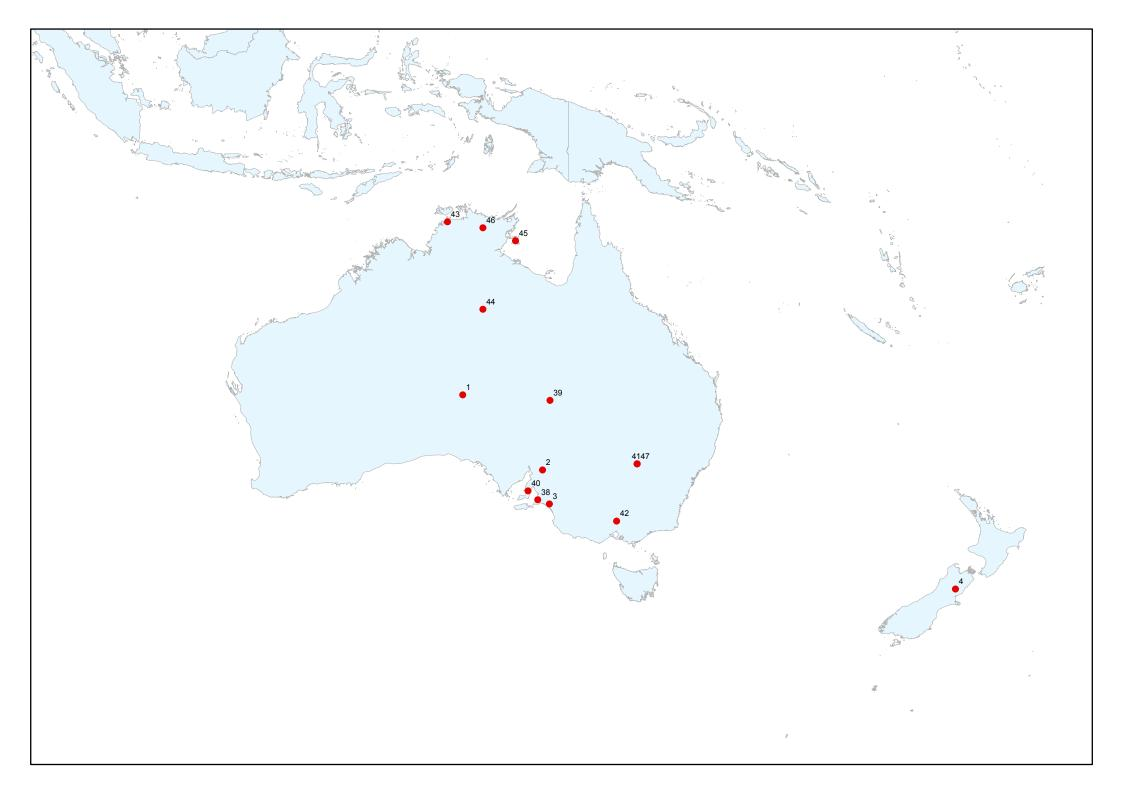
## Working Group on the Promotion of Indigenous and Minority Group Place Names

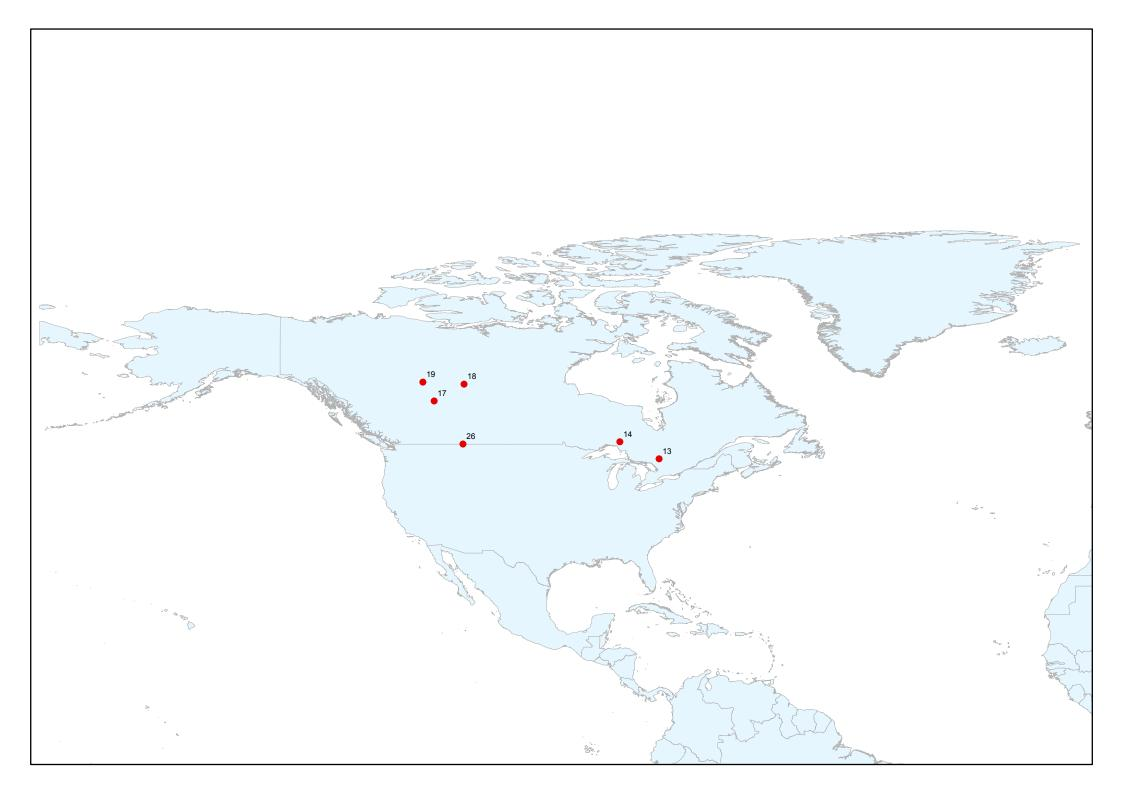
## Summary Report on Indigenous and Minority Group Place Names Projects and Initiatives

**Edition 1** 









Country	Australia	Record Number	2
Language / Cultural Group	Adnyamathanha		
Date of input	01/10/2003 Da	te of last update	01/10/2003
Status of Language	Unofficial		
Number of names	300		
Status of Names	Offical and unofficial		
Latitude	-32.82		
Longitute	138.89		
Reason for collection	Language retention program		
Collected by	Dorothy Tunbridge		
Date span of collection period			
Relevant publication	"Flinders Ranges Dreaming" by	Dorothy Tunbridge	
Comments	Information was gathered form with their approval. There are s released due to cultural sensitivi	ome place names that	
Size of Community / Speakers of language			
Standard Orthography	Adnyamathanha		
Single / Multiple languag	Single		
Region / Area	North Flinders Ranges, South A	ustralia	
Contact people	Geographical Names Unit, PO I 5001	Box 1354 Adelaide So	outh Australia
Legal framework			

Country	Australia	Record Number	45
Language / Cultural Group	Anindilyakwa		
Date of input	12/06/2007 <b>Da</b>	ite of last update	12/06/2007
Status of Language	Unofficial		
Number of names	50		
Status of Names	Official		
Latitude	-14.028802518575		
Longitute	136.673728023295		
Reason for collection	Place names survey		
Collected by	Stuart Duncan		
Date span of collection period			
Relevant publication			
Comments	Coastal Features of Groote Eyl	andt	
Size of Community / Speakers of language			
Standard Orthography			
Single / Multiple languag			
Region / Area			
Contact people	Secretary, Place Names Comm Department of Planning & Infr PO Box 1680 DARWIN NT 0801		
Legal framework			

Country	Australia	Record Number	39
Language / Cultural Group	Diari , Yandrawandha, Yawarra	warrka	
Date of input	12/06/2007 <b>Da</b>	te of last update	12/06/2007
Status of Language	Unofficial		
Number of names	3500		
Status of Names	Offical and unofficial		
Latitude	-27.1148182364907		
Longitute	139.503774984844		
Reason for collection	Ethnographic research		
Collected by	Reverend J G Reuther		
Date span of collection period			
Relevant publication	'Australian Aboriginal Place Na	mes' by J G Reuther	
Comments	Reuther served as a missionary This matterial is taken from the recorded.		
Size of Community / Speakers of language			
Standard Orthography			
Single / Multiple languag	Single		
Region / Area	North east of South Australia		
Contact people	Geographical Names Unit, PO I 5001	Box 1354 Adelaide Sc	outh Australia
Legal framework			

Country	Australia	Record Number	38
Language / Cultural Group	Kaurna		
Date of input	12/06/2007 <b>Da</b>	te of last update	12/06/2007
Status of Language	Unofficial		
Number of names	365		
Status of Names	Offical and unofficial		
Latitude	-35.2626430228626		
Longitute	138.494500579662		
Reason for collection	Kaurna Place Names Web Site		
Collected by	Kaurna Warr Pintyandi		
Date span of collection period			
Relevant publication			
Comments	The web site is designed to show people to the land and to educat		
Size of Community / Speakers of language			
Standard Orthography	Teichelmann & Schurmann		
Single / Multiple languag	Single		
Region / Area	In and around Adelaide, South	Australia	
Contact people	Geographical Names Unit, PO I 5001	Box 1354 Adelaide Sou	uth Australia
Legal framework			

Country	Australia	Record Number	43
Language / Cultural Group	Larrakia	-	
Date of input	12/06/2007 <b>Da</b>	ite of last update	12/06/2007
Status of Language	Unofficial		
Number of names	50		
Status of Names	Official and unofficial		
Latitude	-12.4754811529091		
Longitute	131.094588959644		
Reason for collection	Place names survey		
Collected by	Dr Mark Harvey		
Date span of collection period			
Relevant publication			
Comments	Place names around Darwin		
Size of Community / Speakers of language			
Standard Orthography			
Single / Multiple languag	Single		
Region / Area	Darwin, Northern Territory		
Contact people	Secretary, Place Names Comm Department of Planning & Infr PO Box 1680 DARWIN NT 0801		
Legal framework			

Country	Australia	Record Number 3
Language / Cultural Group	Narrindjeri	
Date of input	02/10/2003 <b>Da</b>	te of last update 02/10/2003
Status of Language	Unofficial	
Number of names	200	
Status of Names	Offical and unofficial	
Latitude	-35.61	
Longitute	139.45	
Reason for collection	Ethnographic research	
Collected by	Norman Tindale	
Date span of collection period		
Relevant publication		
Comments	particular extract was compiled	ndale over a number of years. This by Tindale in 1984 and forwarded to who established spatial locations and neral use of the names
Size of Community / Speakers of language		·
Standard Orthography		
Single / Multiple languag	Single	
Region / Area	Adjacent to the Coorong and Lo	ower Murray Lakes in South Australia
Contact people	Geographical Names Unit, PO I 5001	Box 1354 Adelaide South Australia
Legal framework		

Country	Australia	Record Number	40
Language / Cultural Group	Narungga		
Date of input	12/06/2007	Date of last update	12/06/2007
Status of Language	Unofficial		
Number of names		220	
Status of Names	Offical and unofficial		
Latitude	-34.539615658	2595	
Longitute	137.69971842	29498	
Reason for collection	Ethnographic research		
Collected by	Norman Tindale		
Date span of collection period			
Relevant publication			
Comments	Associated with a languag	ge revitalisation project and a ting to heritage retention.	ın Indigenous
Size of Community / Speakers of language			
Standard Orthography			
Single / Multiple languag	Single		
Region / Area	Yorke Peninsula, South A	ustralia	
Contact people	Geographical Names Unit 5001	t, PO Box 1354 Adelaide So	outh Australia
Legal framework			

Country	Australia	Record Number	1
Language / Cultural Group	Pitjantjatjara / Yankuntjatjara		
Date of input	01/10/2003 Da	te of last update	01/10/2003
Status of Language	Unofficial		
Number of names	600		
Status of Names	Official		
Latitude	-26.66		
Longitute	132.34		
Reason for collection	Place names survey		
Collected by	Geographical Names Section, D	epartment of Environr	n
Date span of collection period	July 2003 - October 2003		
Relevant publication			
Comments	Information was recorded in the who had the relavent traditional verified by Dr Cluff Goddard, li information was authorised by t in the general State nomenclature.	knowledge, recording inguist and the public r he relevant communiti	accuracy was relase of the
Size of Community / Speakers of language	Approx 1000		
Standard Orthography	Pitjantjatjara		
Single / Multiple languag	Single		
Region / Area	North West of South Australia		
Contact people	Geographical Names Unit, PO 15001	Box 1354 Adelaide So	outh Australia
Legal framework			

Country	Australia	Record Number	41
Language / Cultural Group	Various		
Date of input	12/06/2007	ate of last update	12/06/2007
Status of Language	Unofficial		
Number of names			
Status of Names	Offical and unofficial		
Latitude	-32.322914194336	3	
Longitute	146.63454885458	9	
Reason for collection	Heritage retention		
Collected by	Geographical Names Board of	New South Wales	
Date span of collection period	Ongoing		
Relevant publication			
Comments	A series of workshops were or with a theme of promoting resculture through place names.		
Size of Community / Speakers of language			
Standard Orthography			
Single / Multiple languag	Single		
Region / Area	New South Wales		
Contact people	Secretary, Geographic Names Land and Property Informatio PO Box 143 BATHURST NSW 2795		
Legal framework			

Country	Australia	Record Number	42
Language / Cultural Group	Various		
Date of input	12/06/2007 <b>Da</b>	te of last update	12/06/2007
Status of Language	Unofficial		
Number of names			
Status of Names	Official and unofficial		
Latitude	-37.0166094827703		
Longitute	144.964854878466		
Reason for collection	Heritage retention		
Collected by	Various		
Date span of collection period	2002-2003		
Relevant publication			
Comments	A series of workshops were orgawith a theme of promoting respeculture through place names.		
Size of Community / Speakers of language			
Standard Orthography			
Single / Multiple languag	Single		
Region / Area	Whole of Victoria, Australia		
Contact people	Registrar of Geographic Names	, PO Box 500 East Me	lbourne 3001
Legal framework	Geographic Place Names Act (7	//1998)	

Country	Australia	Record Number	44
Language / Cultural Group	Various	J	
Date of input	12/06/2007 <b>Da</b>	te of last update	12/06/2007
Status of Language	Unofficial		
Number of names	1000		
Status of Names	Official		
Latitude	-19.6484190119498		
Longitute	134.002217661498		
Reason for collection	Mapping Purposes		
Collected by	Secretary, Place Names Commi	ttee	
Date span of collection period	1988-2007		
Relevant publication			
Comments	Ongoing project to record Abor current and abandoned together		
Size of Community / Speakers of language			
Standard Orthography			
Single / Multiple languag	Single		
Region / Area	Northern Territory		
Contact people	Secretary, Place Names Commit Department of Planning & Infra PO Box 1680 DARWIN NT 0801		
Legal framework			

Country	Australia	Record Number	46
Language / Cultural Group	Various		
Date of input	12/06/2007 <b>Da</b>	te of last update	12/06/2007
Status of Language	Unofficial		
Number of names	100		
Status of Names	Unofficial		
Latitude	-12.9679565478868		
Longitute	134.002217661498		
Reason for collection	Place names survey		
Collected by	Ursula Zarr		
Date span of collection period			
Relevant publication			
Comments	Recording of stream names in A	rmhen Land	
Size of Community / Speakers of language			
Standard Orthography			
Single / Multiple languag			
Region / Area			
Contact people	Secretary, Place Names Commi Department of Planning & Infra PO Box 1680 DARWIN NT 0801		
Legal framework			

Country	Australia	Record Number	47
Language / Cultural Group	Various	-	
Date of input	12/06/2007 <b>Da</b>	te of last update	12/06/2007
Status of Language	Unofficial		
Number of names	26		
Status of Names	Official		
Latitude	-32.3229141943363		
Longitute	146.654787569451		
Reason for collection	Heritage retention		
Collected by	Geographical Names Board of	New South Wales	
Date span of collection period	Ongoing		
Relevant publication			
Comments	Names used throughout the Sta	te for dual naming purp	oses
Size of Community / Speakers of language			
Standard Orthography			
Single / Multiple languag	Single		
Region / Area	New South Wales		
Contact people	Secretary, Geographic Names I Land and Property Information PO Box 143 BATHURST NSW 2795	Board of NSW	
Legal framework			

Country	Austria	Record Number	37
Language / Cultural Group	Burgenland-Croatian		
Date of input	12/06/2007 <b>Da</b>	te of last update	12/06/2007
Status of Language	regionally official		
Number of names			
Status of Names	Official		
Latitude	47.5		
Longitute	16.5		
Reason for collection	topographic survey, signposts, t	ise in official documents	
Collected by	Statistics Austria, Federal Offic	e for Metrology and Surv	veying
Date span of collection period	regularly updated		
Relevant publication	Austrian Map 1: 50,000; Gazett No. 170/2000	eer of Austria, Federal L	aw Gazetteer
Comments	(1) Names of settlements official Gazetteer, (2) Names of natural 1:50,000		
Size of Community / Speakers of language	16,245 (2001)		
Standard Orthography	Burgenland-Croatian		
Single / Multiple languag	Settlement names: German + H	ungarian	
Region / Area	Parts of the Federal Province of	Burgenland	
Contact people	AKO (National names board, is	olde.hausner@oeaw.ac.a	it)
Legal framework	Naming of populated places (se Austrian State Treaty as of 1955 No. 170/2000; naming of natura guidelines of the Federal Office	5 and corresponds to Federal features is based on interest in the second	eral Decree ernal

Country	Austria	Record Number	33
Language / Cultural Group	Hungarian		
Date of input	12/06/2007 <b>Da</b>	te of last update	12/06/2007
Status of Language	regionally official		
Number of names	4		
Status of Names	Official		
Latitude	47.5		
Longitute	16.5		
Reason for collection	topographic survey, signposts, u	se in official document	ts
Collected by	Statistics Austria, Federal Office for Metrology and Surveying		
Date span of collection period	regularly updated		
Relevant publication	Austrian Map 1: 50,000; Gazett No. 170/2000	eer of Austria, Federal	Law Gazetteer
Comments	(1) Names of settlements official Gazetteer, (2) Names of natural		
Size of Community / Speakers of language	4,704 (2001)		
Standard Orthography	Hungarian standard language		
Single / Multiple languag	Settlement names: German + Hungarian		
Region / Area	Parts of the Federal Province of Burgenland		
Contact people	AKO (National names board, isolde.hausner@oeaw.ac.at)		
Legal framework	Naming of populated places (see Decree No. 170/2000; naming of guidelines of the Federal Office	of natural features is bas	sed on internal

Country	Austria	Record Number	32
Language / Cultural Group	Roma	1	
Date of input	12/06/2007 <b>Da</b>	te of last update	12/06/2007
Status of Language	Official		
Number of names	43		
Status of Names	Unofficial		
Latitude	47.5		
Longitute	16.5		
Reason for collection	documentation, codification of t	the Roma language	
Collected by	University of Graz in collaborat Burgenland	ion with the Provincia	l Archive of
Date span of collection period	1993-2001		
Relevant publication	SEEDOCH, J.: Verzeichnis der deutscher, ungarischer, kroatisc 2001.		
Comments	Scientific work		
Size of Community / Speakers of language	263 (2001)		
Standard Orthography	Austrian standard of Romanes		
Single / Multiple languag	not relevant		
Region / Area	Parts of the Federal Province of	Burgenland	
Contact people	AKO (National names board, is	olde.hausner@oeaw.a	c.at)
Legal framework	Related to Federal Law No. 396	5/1976	

Country	Austria	Record Number	29
Language / Cultural Group	Slovene	J	
Date of input	12/06/2007 <b>Da</b>	te of last update	12/06/2007
Status of Language	regionally official		
Number of names			
Status of Names	Unofficial		
Latitude	46.5		
Longitute	14		
Reason for collection	documentation		
Collected by	Dr. Isolde Hausner		
Date span of collection period	1905-1982		
Relevant publication	ZDOVC, P.: Die slowenischen krajevna imena na avstrijskem I		
Comments	Extended collection of toponym	as	
Size of Community / Speakers of language	12,554 (2001)		
Standard Orthography	Slovene standard orthography		
Single / Multiple languag	not relevant		
Region / Area	Austria		
Contact people			
Legal framework			

Country	Austria	Record Number	30
Language / Cultural Group	Slovene		
Date of input	12/06/2007 <b>Da</b>	ate of last update	12/06/2007
Status of Language	regionally official		
Number of names	191		
Status of Names	Official		
Latitude	46.5		
Longitute	14		
Reason for collection	topographic survey, signposts,	use in official documen	ts
Collected by	Statistics Austria, Federal Offic	e for Metrology and Su	irveying
Date span of collection period	regularly updated		
Relevant publication	Austrian Map 1: 50,000; Gazet No. 396/1976, 306-307-308/19		Law Gazetteer
Comments	(1) Names of settlements offici Gazetteer, (2) Names of natural 1:50,000		
Size of Community / Speakers of language	12,554 (2001)		
Standard Orthography	Slovene standard orthography		
Single / Multiple languag	Settlement names: German + Hungarian		
Region / Area	parts of the Federal province of Carinthia		
Contact people	AKO (National names board, isolde.hausner@oeaw.ac.at)		
Legal framework	Naming of populated places (see Austrian State Treaty as of 195 396/1976 and Decrees No. 306 features is based on internal gu Metrology and Surveying	5 and corresponds to Fe-307-308/1977; naming	ederal Law No.

Country	Canada	Record Number	26
Language / Cultural Group	Blackfoot		
Date of input	12/06/2007 <b>Da</b>	te of last update	12/06/2007
Status of Language			
Number of names	175		
Status of Names	Offical and unofficial		
Latitude	49.0000000000001		
Longitute	-111.33		
Reason for collection	Place names survey		
Collected by	Blackfoot member under the sup Names Program	pervision of the Albert	a Geographical
Date span of collection period	February – March, 2004		
Relevant publication			
Comments	All information is subject to Fre of Privacy legislation	edom of Information a	and Protection
Size of Community / Speakers of language			
Standard Orthography	Roman with some diacritics, no	t standardized	
Single / Multiple languag	Multiple, primarily Kainai, Piik Blackfoot)	uni, Siksika (All are w	vithin
Region / Area	Southern Alberta and into the Uhttp://www.glenbow.org/blackfoitory.html for a map of territory by the Blackfoot.	oot/teacher_toolkit/eng	
Contact people	Secretariat, Geographical Name StreetOttawa, Ontario, Canadak		-615 Booth
Legal framework			

Country	Canada	Record Number	17
Language / Cultural Group	Cree, Métis, French		
Date of input	12/06/2007 <b>Da</b>	te of last update	12/06/2007
Status of Language	Unknown		
Number of names	287		
Status of Names	Offical and unofficial		
Latitude	56.0000000000001		
Longitute	-116		
Reason for collection	Place names survey		
Collected by	Gift Lake Metis Settlement elde Geographical Names Program	ers' society on behalf of	f the Alberta
Date span of collection period	February to March 2004		
Relevant publication			
Comments	Main data collection area was o 84 B and K. All information is s and Protection of Privacy legisla	subject to Freedom of I	
Size of Community / Speakers of language			
Standard Orthography	Roman, but not standardized		
Single / Multiple languag	Single and multiple		
Region / Area	Municipal District of Big Lakes No. 131, Municipal District of C Municipal District of Lesser Sla	Opportunity No. 17, and	
Contact people	Secretariat, Geographical Name StreetOttawa, Ontario, Canadak		- 615 Booth
Legal framework			

Country	Canada	Record Number	19
Language / Cultural Group	Dene Tha', Dunne Za, Cree, M	étis	
Date of input	12/06/2007 <b>Da</b>	te of last update	12/06/2007
Status of Language	Unofficial		
Number of names			
Status of Names	Unofficial		
Latitude	59.05		
Longitute	-117.83		
Reason for collection	Place names survey		
Collected by	Contractors under the supervision Program	on of Alberta Geograph	nical Names
Date span of collection period	1984		
Relevant publication	There was an internal report dordepartment for the Dene Tha'/D		
Comments	273 new names, 56 official names, additional data on 50 official stablished names, and 25 histoincluded NTS maps 84 J, K, L, National Park of Canada). All in Information and Protection of P	ficial names, 49 unconf rical/archival names. T M, N, O (excluding Wonformation is subject to	irmed locally the study area od Buffalo
Size of Community / Speakers of language			
Standard Orthography	Roman, but not standardized		
Single / Multiple languag	Multiple		
Region / Area	Municipal District of Mackenzi	e	
Contact people	Secretariat, Geographical Name StreetOttawa, Ontario, Canadal		- 615 Booth
Legal framework			

Country	Canada	Record Number	18
Language / Cultural Group	English, Chipewyan, and Cree	-	
Date of input	12/06/2007 <b>Da</b>	te of last update	12/06/2007
Status of Language			
Number of names	59		
Status of Names	Unofficial		
Latitude	58.72		
Longitute	-111.17		
Reason for collection	Place names survey		
Collected by	Local historical group on behalt Program	f of the Alberta Geogra	phical Names
Date span of collection period	1994		
Relevant publication			
Comments	All information is subject to Front Privacy legislation	eedom of Information a	nd Protection
Size of Community / Speakers of language			
Standard Orthography	Roman		
Single / Multiple languag	Multiple		
Region / Area	Regional Municipality of Wood	l Buffalo	
Contact people	Secretariat, Geographical Name StreetOttawa, Ontario, Canadal		- 615 Booth
Legal framework			

Country	Canada	Record Number	13
Language / Cultural Group	Ojibwa / Anishinawbeg		
Date of input	12/06/2007 <b>Da</b>	te of last update	12/06/2007
Status of Language	Unofficial		
Number of names	660		
Status of Names	Unofficial		
Latitude	46.6134917730737		
Longitute	-79.5293609232874		
Reason for collection	Heritage and place names surve	у	
Collected by	Craig Macdonald		
Date span of collection period			
Relevant publication	Historical Map of Temagami by the Ontario Geographic Names		onsored by
Comments	Data collection took over 27 yea until 1900. Map includes the na creeks, island and highlands – a Anishinawbeg	mes of 660 features – la	akes, rivers,
Size of Community / Speakers of language	50 000		
Standard Orthography	Spellings selected by author of	map to ensure phonetic	consistency, a
Single / Multiple languag	Single		
Region / Area	Lake Temagami area		
Contact people	Secretariat, Geographical Names Board of Canada634 – 615 Booth StreetOttawa, Ontario, CanadaK1A 0E9		
Legal framework	Author of map has been called as a witness during land claim hearings presided over by the Ontario Supreme Court. Testimony established that forefathers of current aboriginals had fully utilized the land since at least the 1600s.		

Country	Canada	Record Number	14
Language / Cultural Group	Various aboriginal languages		
Date of input	12/06/2007 <b>D</b>	ate of last update	12/06/2007
Status of Language	Unofficial		
Number of names	5	9	
Status of Names	Rescinded – unofficial names		
Latitude	49.364063239522		
Longitute	-85.8871821644414	1	
Reason for collection	Identified all official names co identify woman of aboriginal or rescind these names in the reco	origin, i.e., "Squaw" and	
Collected by	Ontario Geographic Names Bo	pard	
Date span of collection period	2002		
Relevant publication	Ontario Geographic Naming D	Decisions	
Comments	Replacement names are considerable	lered on a case by case b	asis.
Size of Community / Speakers of language			
Standard Orthography	British English		
Single / Multiple languag	Single		
Region / Area	Province of Ontario		
Contact people	Secretariat, Geographical Nam StreetOttawa, Ontario, Canada		- 615 Booth
Legal framework	Offensive names were rescindent	ed and are no longer offi	cial for

Country	Finland		Record Number	7
Language / Cultural Group	Inari Saami			
Date of input	12/06/2007	Da	te of last update	12/06/2007
Status of Language	Semi official			
Number of names		4500		
Status of Names	Unofficial. However, all been checked and approv Languages of Finland, ar standardisation of geogr	ed by to adviso	he Research Institute fory organ in matters rel	or the
Latitude		68.83		
Longitute		27		
Reason for collection	The completing and extending of the Topographic Database of the National Land Survey of Finland to cover the whole of Finland, Act on the Saami Parliament (1995), the renovation of the Saami orthography (1979), place names research, the needs of other national institutions, such as the administration of forestry, which publish, e.g., books and maps of national parks and wilderness areas.			
Collected by	The National Land Surve Languages of Finland, or university students, priva	ther loc	al and national organis	
Date span of collection period	-2007			
Relevant publication	The Topographic Databa and 1:50,000 published I map and place name bro (http://www.karttapaikka Institute for the Languag	oy the N wsing s a.fi), the	National Land Survey, 'ervice by the National Renames Archive of the	The MapSite, a Land Survey
Comments				
Size of Community / Speakers of language	300			
Standard Orthography	The Nordic Saami Coun	cil adop	oted a uniform orthogra	aphy for North
Single / Multiple languag	Multiple			
Region / Area	North Saami is spoken in municipalities. Inari Saa municipality, and Inari S	mi and	Skolt Saami are spoke	
Contact people	Ms. Kaarina Vuolab-Lol of Finland, kvuolab@ko Land Survey of Finland,	tus.fi aı	nd Mr. Teemu Leskine	
Legal framework				

Country	Finland	Record Number	6
Language / Cultural Group	North Saami	•	
Date of input	12/06/2007 <b>Da</b>	te of last update	12/06/2007
Status of Language	Semi official		
Number of names	6300		
Status of Names	Unofficial. However, all Finnish been checked and approved by t Languages of Finland, an adviso standardisation of geographic n	he Research Institute f ory organ in matters rel	or the
Latitude	68.83		
Longitute	27		
Reason for collection	The completing and extending of National Land Survey of Finlan on the Saami Parliament (1995) orthography (1979), place namnational institutions, such as the publish, e.g., books and maps of	d to cover the whole of , the renovation of the es research, the needs of administration of fore	f Finland, Act Saami of other stry, which
Collected by	The National Land Survey of Finland, the Research Institute for the Languages of Finland, other local and national organisations, university students, private people.		
Date span of collection period	-2007		
Relevant publication	The Topographic Database and and 1:50,000 published by the N map and place name browsing s (http://www.karttapaikka.fi), the Institute for the Languages of Fi	National Land Survey, 'ervice by the National e Names Archive of the	The MapSite, a Land Survey
Comments			
Size of Community / Speakers of language	1700		
Standard Orthography	The Nordic Saami Council adop	oted a uniform orthogra	aphy for North
Single / Multiple languag	Multiple		
Region / Area	North Saami is spoken in Enont municipalities. Inari Saami and municipality, and Inari Saami o	Skolt Saami are spoke	
Contact people	Ms. Kaarina Vuolab-Lohi, the F of Finland, kvuolab@kotus.fi ar Land Survey of Finland, teemu.	nd Mr. Teemu Leskine	
Legal framework			

Country	Finland	Record Number	8
Language / Cultural Group	Skolt Saami		
Date of input	12/06/2007	ate of last update	12/06/2007
Status of Language	Semi official		
Number of names	2:	50	
Status of Names	Unofficial. However, all Finn been checked and approved by Languages of Finland, an adv standardisation of geographic	the Research Institute f sory organ in matters rel	or the
Latitude	69.000000000000	1	
Longitute	28.0000000000000	1	
Reason for collection	The completing and extending National Land Survey of Find on the Saami Parliament (199 orthography (1979), place na national institutions, such as the publish, e.g., books and maps	and to cover the whole of 5), the renovation of the mes research, the needs one administration of fore	f Finland, Act Saami of other stry, which
Collected by	The National Land Survey of Languages of Finland, other I university students, private pe	ocal and national organis	
Date span of collection period	-2007		
Relevant publication	The Topographic Database ar and 1:50,000 published by the map and place name browsing (http://www.karttapaikka.fi), Institute for the Languages of	National Land Survey, service by the National he Names Archive of the	The MapSite, a Land Survey
Comments			
Size of Community / Speakers of language	300		
Standard Orthography	The Nordic Saami Council ad	opted a uniform orthogra	aphy for North
Single / Multiple languag	Multiple		
Region / Area	North Saami is spoken in Enc municipalities. Inari Saami ar municipality, and Inari Saami	d Skolt Saami are spoke	
Contact people	Ms. Kaarina Vuolab-Lohi, the of Finland, kvuolab@kotus.fi Land Survey of Finland, teem	and Mr. Teemu Leskine	
l egal framework			

Country	Germany	Record Number	31
Language / Cultural Group	Danish	-	
Date of input	12/06/2007 <b>Da</b>	ite of last update	12/06/2007
Status of Language	Official		
Number of names			
Status of Names			
Latitude	54.8000000000001		
Longitute	9.30000000000001		
Reason for collection			
Collected by			
Date span of collection period			
Relevant publication			
Comments	no names published		
Size of Community / Speakers of language	50000		
Standard Orthography	Danish alphabet		
Single / Multiple languag			
Region / Area	Land Schleswig-Holstein		
Contact people			
Legal framework	European Charter for Regional Languages (in Germany in forc German-Danish Declaration about Minority (1955)	e since 1998),	

Country	Germany	Record Number	21
Language / Cultural Group	Lower Sorbian		
Date of input	12/06/2007 <b>Da</b>	te of last update	12/06/2007
Status of Language	Official		
Number of names	461		
Status of Names	Official		
Latitude	51.8		
Longitute	14.3000000000001		
Reason for collection	Language retention		
Collected by	Landesvermessung und Geobasi	isinformation Branden	burg
Date span of collection period	1969 - 2007		
Relevant publication	Gemeindeverzeichnis Brandenb und Geobasisinformation Brand		esvermessung
Comments			
Size of Community / Speakers of language	20000		
Standard Orthography	German alphabet and		
Single / Multiple languag	Multiple		
Region / Area	Land Brandenburg		
Contact people	Landesvermessung und Geobasisinformation Brandenburg, Robert-Haveman Straße 2 u. 4, 15236 Frankfurt (Oder), Germany, www.geobasi De		
Legal framework	European Charter for Regional a Languages (in Germany in force Unification treaty between the F Republic of Germany and the G Democratic Republic (1990), So Land Brandenburg (Sorben-Ges Brandenburg) (1994)	e since 1998), Federal erman orbs Act in the	

Country	Germany	Record Number	22
Language / Cultural Group	North Frisian	•	
Date of input	12/06/2007 <b>Da</b>	te of last update	12/06/2007
Status of Language	Official		
Number of names	75		
Status of Names	Semi-official		
Latitude	54.6000000000001		
Longitute	9.000000000000006		
Reason for collection	Language retention		
Collected by	Nordfriisk Instituut		
Date span of collection period	2003		
Relevant publication	List provided by Nordfriisk Inst	ituut, Bredstedt/Bräist	
Comments			
Size of Community / Speakers of language	10000		
Standard Orthography	German alphabet and		
Single / Multiple languag	Multiple		
Region / Area	Land Schleswig-Holstein		
Contact people	Nordfriisk Instituut, Süderstr. 3 25821 Bredstedt/Bräist, Germany, www.nordfriiskinstituut.de	0,	
Legal framework	European Charter for Regional a Languages (in Germany in force Frisians Act in the Land Schless (Friesisch-Gesetz im Land Schle (2004)	e since 1998), wig-Holstein	

Country	Germany	Record Number	36
Language / Cultural Group	Romany	-	
Date of input	12/06/2007 <b>Da</b>	te of last update	12/06/2007
Status of Language	Official		
Number of names			
Status of Names			
Latitude	50.9000000000001		
Longitute	10.3000000000001		
Reason for collection			
Collected by			
Date span of collection period			
Relevant publication			
Comments	no names published		
Size of Community / Speakers of language	70000		
Standard Orthography	German alphabet		
Single / Multiple languag			
Region / Area	scattered all over Germany		
Contact people			
Legal framework	European Charter for Regional a Languages (in Germany in force		

Country	Germany	Record Number	28
Language / Cultural Group	Saterfrisian		
Date of input	12/06/2007 Da	te of last update	12/06/2007
Status of Language	Official		
Number of names	5		
Status of Names	Semi-official		
Latitude	53.1		
Longitute	7.70000000000005		
Reason for collection	Language retention		
Collected by	Municipality of Saterland/Seelt	erlound	
Date span of collection period	2000		
Relevant publication	List provided by municipality of	f Saterland/Seelterlound	I
Comments			
Size of Community / Speakers of language	2000		
Standard Orthography	German alphabet		
Single / Multiple languag	Multiple		
Region / Area	Land Niedersachsen		
Contact people	Gemeinde Saterland/Seelterlound, Hauptstraße 507, 26683 Saterland, Germany, www.saterland.de		
Legal framework	European Charter for Regional Languages (in Germany in forc		

Country	Germany	Record Number	9
Language /	Upper Sorbian		
Cultural Group			
Date of input	12/06/2007 <b>Da</b>	te of last update	12/06/2007
Status of Language	Official		
Number of names	233		
Status of Names	Official		
Latitude	51.4000000000001		
Longitute	14.4		
Reason for collection	Language retention		
Collected by	Statistisches Landesamt des Fre	istaates Sachsen	
Date span of collection period	1969 - 2007		
Relevant publication	Gemeindeverzeichnis Sachsen p des Freistaates Sachsen	provided by Statistisch	es Landesamt
Comments			
Size of Community / Speakers of language	40000		
Standard Orthography	German alphabet and		
Single / Multiple languag	Multiple		
Region / Area	Freistaat Sachsen		
Contact people	Statistisches Landesamt des Freistaates Sachsen, Macherstraße 63, 01917 Kamenz/Kamjenc, Germany, www.statistik.sachsen.de		
Legal framework	European Charter for Regional a Languages (in Germany in force Unification treaty between the F Republic of Germany and the G Democratic Republic (1990), Sa (Sächsisches Sorben-Gesetz) (19	e since 1998), Federal erman ixon Sorbs Act	

Country	Italy	Record Number	20
Language / Cultural Group	Catalan	1	
Date of input	12/06/2007 <b>Da</b>	te of last update	12/06/2007
Status of Language	Unofficial		
Number of names	0		
Status of Names	Unofficial		
Latitude	40.6000000000001		
Longitute	8.30000000000007		
Reason for collection	Mapping Purposes		
Collected by	Autonomous Region of Sardinia	ı	
Date span of collection period			
Relevant publication			
Comments			
Size of Community / Speakers of language			
Standard Orthography			
Single / Multiple languag	Multiple		
Region / Area	municipality		
Contact people	Villa Devoto, Via Oslavia, 2 09	100 Cagliari	
Legal framework			

Country	Italy	Record Number	25
Language / Cultural Group	French		
Date of input	12/06/2007 <b>Da</b>	te of last update	12/06/2007
Status of Language	Official		
Number of names	0		
Status of Names	Official		
Latitude	45.7000000000001		
Longitute	7.30000000000001		
Reason for collection	Mapping Purposes		
Collected by	Autonomous Region of Valle d	'Aosta/Vallée d'Aoste	
Date span of collection period			
Relevant publication			
Comments			
Size of Community / Speakers of language			
Standard Orthography			
Single / Multiple languag	Multiple		
Region / Area	region		
Contact people	Piazza Manzetti, 2 11100 Aosta		
Legal framework			

Country	Italy	Record Number	34
Language / Cultural Group	German		
Date of input	12/06/2007 <b>Da</b>	e of last update	12/06/2007
Status of Language	Official		
Number of names	0		
Status of Names	Official		
Latitude	46.5		
Longitute	11.3		
Reason for collection	Mapping Purposes		
Collected by	Autonomous Province of Bolzar	no/Bozen	
Date span of collection period			
Relevant publication			
Comments			
Size of Community / Speakers of language			
Standard Orthography			
Single / Multiple languag	Multiple		
Region / Area	province		
Contact people	Palazzo Provinciale 1, Via Crisp	ni, 2 39100 Bolzano/Bozen	n
Legal framework			

Country	Italy	Record Number	23
Language / Cultural Group	Ladin		
Date of input	12/06/2007 <b>Da</b>	te of last update	12/06/2007
Status of Language	Official		
Number of names	0		
Status of Names	Official		
Latitude	46.5		
Longitute	11.3		
Reason for collection	Mapping Purposes		
Collected by	Autonomous Province of Bolzar	no/Bozen	
Date span of collection period			
Relevant publication			
Comments			
Size of Community / Speakers of language			
Standard Orthography			
Single / Multiple languag	Multiple		
Region / Area	province		
Contact people	Palazzo Provinciale 1, Via Crisp	pi, 2 39100 Bolzano/Bo	ozen
Legal framework			

Country	Italy	Record Number	27
Language / Cultural Group	Ladin		
Date of input	12/06/2007 <b>Da</b>	te of last update	12/06/2007
Status of Language	Official		
Number of names	0		
Status of Names	Official		
Latitude	46.1		
Longitute	11.1		
Reason for collection	Mapping Purposes		
Collected by	Autonomous Province of Trento	)	
Date span of collection period			
Relevant publication			
Comments			
Size of Community / Speakers of language			
Standard Orthography			
Single / Multiple languag	Multiple		
Region / Area	province		
Contact people	Via Romagnosi, 9 38100 Trento	)	
Legal framework			

Country	Italy	Record Number	24
Language / Cultural Group	Sardinian	1	
Date of input	12/06/2007 <b>Da</b>	te of last update	12/06/2007
Status of Language	Unofficial		
Number of names	0		
Status of Names	Unofficial		
Latitude	40		
Longitute	9.00000000000006		
Reason for collection	Mapping Purposes		
Collected by	Autonomous Region of Sardinia	l	
Date span of collection period			
Relevant publication			
Comments			
Size of Community / Speakers of language			
Standard Orthography			
Single / Multiple languag	Multiple		
Region / Area	region		
Contact people	Villa Devoto, Via Oslavia, 2 09	100 Cagliari	
Legal framework			

Country	Italy	Record Number	5
Language / Cultural Group	Slovenian		
Date of input	12/06/2007	Date of last update	12/06/2007
Status of Language	Official		
Number of names			
Status of Names	Official		
Latitude	46	2	
Longitute	13.000000000000	01	
Reason for collection	Mapping Purposes		
Collected by	Autonomous Region of Friuli	Venezia Giulia	
Date span of collection period			
Relevant publication			
Comments			
Size of Community / Speakers of language			
Standard Orthography			
Single / Multiple languag	Multiple		
Region / Area	provinces		
Contact people	Piazza dell'Unità d'Italia, 1 34	1121 Trieste	
Legal framework			

Country	Latvia	Record Number 11
Language / Cultural Group	Latgalian language	
Date of input	12/06/2007 <b>Da</b>	te of last update 12/06/2007
Status of Language	Unofficial	
Number of names	5000	
Status of Names	Unofficial	
Latitude	56.5072500000001	
Longitute	27.33572	
Reason for collection	Mapping Purposes	
Collected by	Laboratory of Toponymy, Depa Geospatial Information Agency LV1004, LATVIA	C 1 3 .
Date span of collection period	1995-2006	
Relevant publication	The dictionary "Latvijas ciemi. izvietojums" (Villages of Latvia	

Location).—Rīga, 2007.

Comments

The dictionary "Latvijas ciemi. Nosaukumi, ģeogrāfiskais izvietojums" (Villages of Latvia. Names, Geographical Location) has been worked out at the Laboratory of Toponymy, Department of Cartography, Latvian Geospatial Information Agency (until 01.01.2006. — State Land Service), in collaboration with scientists (geographers and philologists) of the University of Latvia. The aim of the dictionary is to form and present the system of the names of villages of Latvia. Therefore the chief objectives are: to select and recommend preferred names of villages for further usage; to exclude false and incorrectly written names of villages; to reveal the development of the village names. The publication is based on the names of villages included in both editions of the Satellite Map of the Republic of Latvia, scale 1:50 000, 1st edition published in 1998–1999, 2nd ed. — 2002–2003. Scientific investigation of the names of villages was continued, when the names were verified for the Topographic Map of the Republic of Latvia, scale 1:50 000, and agreed by local governments. The authors of the book have used various sources: materials of expeditions to every civil parish, town and city; the main toponymic dictionaries of Latvia (compiled by V. Dambe, J. Endzelīns, J. Plāķis and V. Zeps; see the List of Literature and Cartographic Sources); Topographic Map of Latvia, scale 1:75 000, published in 1920–1940; decisions on the names of villages adopted by local governments (since 1998); etc. The dictionary comprises 14 012 names of 8879 villages, among them 15 village names in Livonian language and ~5000 village names in Latgalian standard written language. Information on these names that can be obtained from the dictionary is the following: names of villages in the first edition of the Satellite Map of the Republic of Latvia; preferred names of villages; other names, name variants and previous names of villages; remarks on pronunciation of the names of villages; types of villages according to the classification worked out by the authors of the book (the classification indicates the main characteristics of the villages, like number of inhabitants, infrastructure objects, location of farmsteads, etc.): location of the

names of villages on the Satellite Map of Latvia (name of the map sheet and coordinates according to the national geodetic system LKS-92); administrative or territorial unit to which the village belongs (district and civil parish or county).

Size of Community / Speakers of language

200 000

**Standard Orthography** 

Latgalian standard written language

Single / Multiple languag

Latgalian village names in Latgale in Latvian standard language and Latgalian standard written language

Region / Area

Latgale is located in the eastern part of Latvia. Latgale includes completely five districts (Balvi, Krāslava, Ludza, Preiļi, Rēzekne) and partially four districts (Alūksne, Daugavpils, Jēkabpils, Madona). From 1920 to 1944 Latgale also included the Jaunlatgale county, 1,200 square kilometres of it were annexed and made a part of Russia.

Contact people

Zane Cekula Laboratory of Toponymy, Department of Cartography, Latvian Geospatial Information Agency Ojāra Vācieša iela 43, Rīga, LV-1004, LATVIAPhone: +371-67335494Fax: +371-67335496E-mail: zane.cekula@lgia.gov.lv or Dr. Agris TimuškaLR Valsts valodas centrsMerķeļa 13-400, Rīga, LV-1050, LATVIAPhone/fax: +371-67221258E-mail: agris.timuska@vvc.gov.lv

Legal framework

In accordance with the State Language Law of the Republic of Latvia, the Latgalian language is considered a historical variety of the Latvian language, and the Latvian state has to provide the maintenance, protection and development of the Latgalian language. Unfortunately, the Latgalian language is not an official language in Latgale.

Country	Latvia	Record Number 10
Language / Cultural Group	Livonian language group	
Date of input	12/06/2007 <b>Da</b>	te of last update 12/06/2007
Status of Language	semi-official status	
Number of names	15	
Status of Names	Unofficial	
Latitude	57.68285	
Longitute	22.31696	
Reason for collection	Mapping Purposes	
Collected by	Laboratory of Toponymy, Depa Geospatial Information Agency LV1004, LATVIA	
Date span of collection period	1995-2006	
Relevant publication	The dictionary "Latvijas ciemi. izvietojums" (Villages of Latvia	

Location).—Rīga, 2007.

Comments

The dictionary "Latvijas ciemi. Nosaukumi, ģeogrāfiskais izvietojums" (Villages of Latvia. Names, Geographical Location) has been worked out at the Laboratory of Toponymy, Department of Cartography, Latvian Geospatial Information Agency (until 01.01.2006. — State Land Service), in collaboration with scientists (geographers and philologists) of the University of Latvia. The aim of the dictionary is to form and present the system of the names of villages of Latvia. Therefore the chief objectives are: to select and recommend preferred names of villages for further usage; to exclude false and incorrectly written names of villages; to reveal the development of the village names. The publication is based on the names of villages included in both editions of the Satellite Map of the Republic of Latvia, scale 1:50 000, 1st edition published in 1998–1999, 2nd ed. — 2002–2003. Scientific investigation of the names of villages was continued, when the names were verified for the Topographic Map of the Republic of Latvia, scale 1:50 000, and agreed by local governments. The authors of the book have used various sources: materials of expeditions to every civil parish, town and city; the main toponymic dictionaries of Latvia (compiled by V. Dambe, J. Endzelīns, J. Plāķis and V. Zeps; see the List of Literature and Cartographic Sources); Topographic Map of Latvia, scale 1:75 000, published in 1920–1940; decisions on the names of villages adopted by local governments (since 1998); etc. The dictionary comprises 14 012 names of 8879 villages, among them 15 village names in Livonian language and ~5000 village names in Latgalian standard written language. Information on these names that can be obtained from the dictionary is the following: names of villages in the first edition of the Satellite Map of the Republic of Latvia; preferred names of villages; other names, name variants and previous names of villages; remarks on pronunciation of the names of villages; types of villages according to the classification worked out by the authors of the book (the classification indicates the main characteristics of the villages, like number of inhabitants, infrastructure objects, location of farmsteads, etc.): location of the

names of villages on the Satellite Map of Latvia (name of the map sheet and coordinates according to the national geodetic system LKS-92); administrative or territorial unit to which the village belongs (district and civil parish or county).

Size of Community / Speakers of language

30

Standard Orthography

Livonian standard written language

Single / Multiple languag

Latvian standard language and Livonian standard written language

Region / Area

Līvu krasts (Livonian Coast) is located in the northwestern part of Latvia, in the northern part of Kurzeme, in Talsi and Ventspils district

**Contact people** 

Zane Cekula Laboratory of Toponymy, Department of Cartography, Latvian Geospatial Information Agency Ojāra Vācieša iela 43, Rīga, LV-1004, LATVIAPhone: +371-67335494Fax: +371-67335496E-mail: zane.cekula@lgia.gov.lv or Dr. Agris TimuškaLR Valsts valodas centrsMerķeļa 13-400, Rīga, LV-1050, LATVIAPhone/fax: +371-67221258E-mail: agris.timuska@vvc.gov.lv

Legal framework

The Livs (Livonians) are a very small Finnic minority living in Latvia. The main legislative act concerning the use of languages in Latvia – "Valsts valodas likums" (State Language Law) – states: "The State shall ensure the maintenance, protection and development of the Liv language as the language of the indigenous (autochthonous) population" (Section 4). The reality is very far away from this legal statement and legal possibilities. It is assumed that the last person speaking the Liv language perfectly was the late Paulīne Kļaviņa. There is a very small amount (3-5) of Livs of older generation (f. i., Valda Šuvcāne, Viktors Bertholds) still remembering their language as mother tongue relatively good and able to speak this language. Some younger people of Livonian origin (Julgi Stalte, Valts Ernštreits), speaking Latvian as their mother tongue, have learned the Liv language. There are about 200 people declaring themselves as Livs from point of view of the ethnic origin. Enthusiasts take care of maintaining of the Liv language as some kind of still living language; nevertheless it is no longer functioning as a language of social life or family life.

Country	Netherlands	Record Number	54
Language / Cultural Group	Frisian		
Date of input	09/07/2007 <b>Da</b>	te of last update	09/07/2007
Status of Language	Official		
Number of names			
Status of Names	Official		
Latitude	53		
Longitute	6		
Reason for collection	Historical research		
Collected by	Frisian Academy Frisian Academy		
Date span of collection period	2004-2010		
Relevant publication			
Comments	Project aims at linking all version through time for the Frisian language.		re found
Size of Community / Speakers of language			
Standard Orthography			
Single / Multiple languag			
Region / Area	Frisia province		
Contact people			
Legal framework			

Country	Netherlands	Record Number	55
Language / Cultural Group	Frisian		
Date of input	09/07/2007 <b>Da</b>	te of last update	09/07/2007
Status of Language	Official		
Number of names	1000		
Status of Names	Official		
Latitude	53		
Longitute	6		
Reason for collection	Place names survey		
Collected by	Frisian Academy		
Date span of collection period	2002-2003		
Relevant publication	Fryske Wetternammen, Ljouwe	rt 2003	
Comments	All hydronyms in Frisia have bein Frisian	een collected, edited and	d standardised
Size of Community / Speakers of language			
Standard Orthography			
Single / Multiple languag			
Region / Area	Frisia province		
Contact people			
Legal framework			

Country	New Zealand	Record Number	4
Language / Cultural Group	Maori		
Date of input	02/10/2003 Da	te of last update	02/10/2003
Status of Language	Official		
Number of names			
Status of Names	Official		
Latitude	-42.59		
Longitute	172.74		
Reason for collection	Treaty of Waitangi		
Collected by			
Date span of collection period			
Relevant publication			
Comments	Place names are being retained implicite in the Treaty of Treaty extensively used in New Zealan languages.	of Waitangi. Dual na	ming is
Size of Community / Speakers of language			
Standard Orthography			
Single / Multiple languag	Multiple		
Region / Area			
Contact people			
Legal framework	Treaty of Waitangi		

Country	Slovenia	Record Number 15
Language / Cultural Group	Hungarian	
Date of input	12/06/2007 <b>Da</b>	te of last update 12/06/2007
Status of Language	Official	
Number of names		
Status of Names	Official	
Latitude	46.621755675899	
Longitute	16.0992122058694	
Reason for collection	Mapping, standardisation, place	names surveys etc
Collected by	Surveying and Mapping Author	ity of the Republic of Slovenia
Date span of collection period	1995 - 2007	
Relevant publication	Concise gazetteer of Slovenia, l Authority of the Republic of Slovenia	Ljubljana, Surveying and Mapping ovenia, 2001
Comments	24 official Slovenian - Italian nabilingual names are unofficial	ames of settlements, other types of
Size of Community / Speakers of language	7681	
Standard Orthography		
Single / Multiple languag	Multiple	
Region / Area	Slovene-Hungarian bilingual ar Hodoš, Lendava, Moravske Toj	ea is in municipalities: Dobrovnik, blice, Šalovci
Contact people	Marija Brnot (marija.brnot@go Authority of the Republic of Sl Ljubljana, Slovenia	v.si), Surveying and Mapping ovenia, Zemljemerska ulica 12, 1000
Legal framework		

Country	Slovenia	Record Number 16
Language / Cultural Group	Italian	
Date of input	12/06/2007	ate of last update 12/06/2007
Status of Language	Official	
Number of names		
Status of Names	Official	
Latitude	46.01422103925	3
Longitute	13.814261194717	4
Reason for collection	Mapping, standardisation, place	ce names surveys etc
Collected by	Surveying and Mapping Author	ority of the Republic of Slovenia
Date span of collection period	1995 - 2007	
Relevant publication	Concise gazetteer of Slovenia, Authority of the Republic of S	Ljubljana, Surveying and Mapping lovenia, 2001
Comments	30 official Slovenian - Hungar of bilingual names are unoffic	rian names of settlements, other types
Size of Community / Speakers of language	5972	
Standard Orthography		
Single / Multiple languag	Multiple	
Region / Area	Slovene-Italian bilingual area	is in municipalities: Izola, Koper, Piran
Contact people		ov.si), Surveying and Mapping Slovenia, Zemljemerska ulica 12, 1000
Legal framework		

Country	Sudan	Record Number	35
Language / Cultural Group	Nubian (Nobíin)		
Date of input	12/06/2007 <b>Da</b>	te of last update	12/06/2007
Status of Language	Official		
Number of names	1600		
Status of Names	Unofficial		
Latitude	19.933333		
Longitute	30.3166666		
Reason for collection	Heritage, language retention, da	m project	
Collected by	Mahas Project, Department of A & Sudan National Committee of & Muhammad Jalal Hashim		
Date span of collection period	1999 to present		
Relevant publication	1. Bell, Herman and Muhammad History of Settlement Patterns in Language and Place-names, Suc pp. 71-78. 2. Bell, Herman and around the Third Cataract. Ling Notes and Records (in press).	n the Mahas: Evidence lan and Nubia, Bulletin Muhammad Jalal Hashi	from No. 4, 2000, im. Geonames
Comments	The recognition of indigenous S languages in 2005 has given a st of geographical names nationwi	imulus to the investiga	
Size of Community / Speakers of language	400 000		
Standard Orthography	Arabic script, Roman script and	Old Nubian script	
Single / Multiple languag	Bilingual: Nubian and Arabic		
Region / Area	Third Cataract of the Nile: Mah	as	
Contact people	Herman Bell, h.bell@exeter.ac.	uk	
Legal framework	All indigenous Sudanese langua		

Country	Sweden	Record Number	52
Language / Cultural Group	Finnish		
Date of input	09/07/2007 <b>Da</b>	te of last update	09/07/2007
Status of Language	Official		
Number of names			
Status of Names	Official		
Latitude	0		
Longitute	0		
Reason for collection	Map production		
Collected by			
Date span of collection period			
Relevant publication			
Comments			
Size of Community / Speakers of language	300 000		
Standard Orthography	Finnish is written in Standard C	orthography	
Single / Multiple languag	Multiple		
Region / Area	North of Sweden		
Contact people			
Legal framework			

Country	Sweden	Record Number 49
Language / Cultural Group	Lule Saami	
Date of input	09/07/2007 <b>Da</b>	te of last update 09/07/2007
Status of Language	Official	
Number of names		
Status of Names	Official	
Latitude	0	
Longitute	0	
Reason for collection	Map production	
Collected by		
Date span of collection period		
Relevant publication		
Comments		
Size of Community / Speakers of language		
Standard Orthography	North-, Lule and Southsaami ha	s a common nordic ortograhpy
Single / Multiple languag	Multiple	
Region / Area	North of Sweden	
Contact people		
Legal framework		

Country	Sweden	Record Number	53
Language / Cultural Group	Meänkieli		
Date of input	09/07/2007 <b>Da</b>	te of last update	09/07/2007
Status of Language	Official		
Number of names			
Status of Names	Official		
Latitude	0		
Longitute	0		
Reason for collection	Map production		
Collected by			
Date span of collection period			
Relevant publication			
Comments			
Size of Community / Speakers of language			
Standard Orthography	Meänkieli has its own ortograhp	ру	
Single / Multiple languag	Multiple		
Region / Area	North of Sweden		
Contact people			
Legal framework			

Country	Sweden	Record Number	48
Language / Cultural Group	North Saami		
Date of input	09/07/2007 <b>D</b> a	ite of last update	09/07/2007
Status of Language	Official		
Number of names			
Status of Names	Official		
Latitude	0		
Longitute	0		
Reason for collection	Map production		
Collected by	The National Land Survey of S	weden	
Date span of collection period	Ongoing		
Relevant publication			
Comments			
Size of Community / Speakers of language	10 000		
Standard Orthography	North-, Lule and Southsaami ha	as a common nordic ort	ograhpy
Single / Multiple languag	Multiple		
Region / Area	North of Sweden		
Contact people			
Legal framework			

Country	Sweden	Record Number	51
Language / Cultural Group	South Saami		
Date of input	09/07/2007 <b>D</b> a	te of last update	09/07/2007
Status of Language	Official		
Number of names			
Status of Names	Official		
Latitude	0		
Longitute	0		
Reason for collection	Map production		
Collected by			
Date span of collection period			
Relevant publication			
Comments			
Size of Community / Speakers of language			
Standard Orthography	North-, Lule and Southsaami ha	as a common nordic ort	ograhpy
Single / Multiple languag	Multiple		
Region / Area	North of Sweden		
Contact people			
Legal framework			

Country	Sweden	Record Number 50
Language / Cultural Group	Ume Saami	
Date of input	09/07/2007 <b>Da</b>	te of last update 09/07/2007
Status of Language	Official	
Number of names		
Status of Names	Official	
Latitude	0	
Longitute	0	
Reason for collection	Map production	
Collected by		
Date span of collection period		
Relevant publication		
Comments		
Size of Community / Speakers of language		
Standard Orthography	North-, Lule and Southsaami ha	s a common nordic ortograhpy
Single / Multiple languag	Multiple	
Region / Area	North of Sweden	
Contact people		
Legal framework		

Country	Ukraine	Record Number	12
Language / Cultural Group	Various		
Date of input	12/06/2007 <b>Da</b>	te of last update	12/06/2007
Status of Language	Official		
Number of names			
Status of Names	Official		
Latitude	49.3532314014239		
Longitute	31.2131585255215		
Reason for collection	Mapping Purposes		
Collected by	State Service of Cartography, G	eodesy and Cadastre	
Date span of collection period			
Relevant publication			
Comments	Historically established place na and in use in the areas where na There are nearly 100 nationalitie Ukrainians, these include Tatars Germans, Hungarians, Moldavia	tional minorities live c es represented as well a s, Greeks, Bulgarians, I	ompactly.
Size of Community / Speakers of language			
Standard Orthography			
Single / Multiple languag			
Region / Area			
Contact people			
Legal framework			