

# Geographical names and the work of the Office for the Coordination of Humanitarian Affairs

Paolo Palmero UNOCHA unocha.org





## A brief History

1998

The Department for Humanitarian Affairs (DHA) became the Office for the Coordination of Humanitarian Affairs (OCHA) and its mandate refined.

2005

Secretary-General introduced a package of humanitarian reforms to ensure greater predictability, accountability and partnership in the international humanitarian response system.

2006

CERF upgraded to include a US\$450 million grant facility and renamed the Central Emergency Response Fund. 2011

OCHA is coordinating Consolidated Appeals worth nearly US\$ 8.5 billion to assist 50 million people affected by 14 of the world's worst humanitarian crises.




General Assembly
Resolution 2816
created the role
of Disaster Relief
Coordinator and
established the
Office of the UN
Disaster Relief
Coordinator
(UNDRO)
in Geneva.

1991

General Assembly Resolution 46/182 designed to strengthen the UN response to complex emergencies and natural disasters. 2009

General Assembly establishes World Humanitarian Day to be marked every year on 19 August. The Day is a way to increase public understanding of humanitarian assistance activities worldwide.





## **General Assembly Resolution 46/182**

Creation of Emergency Relief Coordinator as a focal point and voice for humanitarian emergencies

#### Establishment of:

- Department for Humanitarian Affairs (which became OCHA in 1998)
- Inter-Agency Standing Committee
- Consolidated Appeals Process
- Central Emergency Revolving Fund

Credit: UN Photo/Mark Garten

#### What We Do

- **Coordination**
- Policy
- Advocacy
- Information Management
- \$ Humanitarian Financing

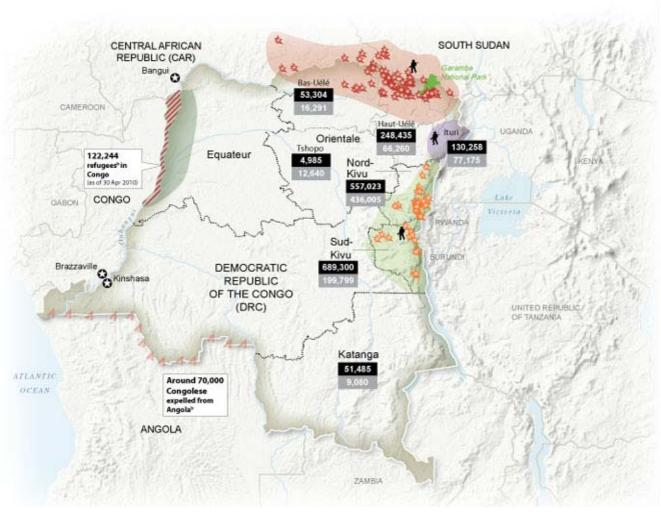


#### Coordination

#### OCHA plays a key role in:

- Assessing situations and needs
- Agreeing common priorities
- Developing common strategies to address issues such as negotiating access, mobilizing funding and other resources
- Clarifying consistent public messaging
- Monitoring progress





# **Information Management**

OCHA collects, analyses and shares information about a crisis among the various organizations involved in the humanitarian response to ensure the coordination system runs efficiently.

## Why we need...

# Standardized geographic names

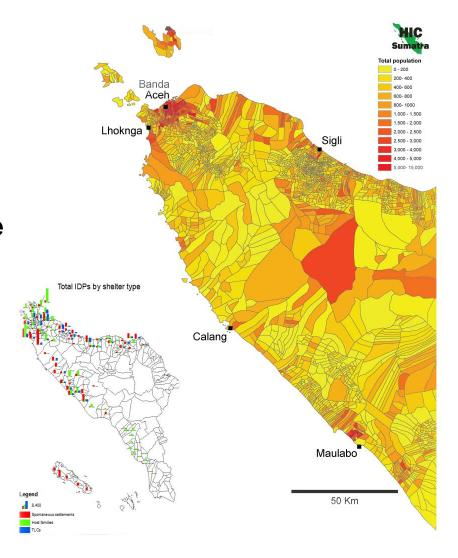
- Geography is the common language, the integrator to make sense of a crisis
- Standard names are need to coordinate the international with the host country

Governorate Capital	Kada Code	Kada	K-Capital Code	Kada Capital
Beirut	LBN11	Beirut		Beirut
Zahleh	LBN21	Baalbek		Baalbek
	LBN22	Hermel		Hermel
	LBN23	Rashaya		Rashaya
	LBN24	Western Beqaa		Jebjennine / Saghbine
	LBN25	Zahleh		Zahleh
Baabda	LBN31	Aley		Aley
	LBN32	Baabda		Baabda
	LBN33	Chouf		Beiteddine
	LBN34	Jbeil		Byblos
	LBN35	Keserwan		Jounieh
	LBN36	Metn		Jdeideh
Nabatyeh	LBN41	Bintjbeil		Bintjbeil
·	LBN42	Hasbeya		Hasbeya
	LBN43	Marjeyoun		Marjeyoun

#### What we need...

#### In terms of Geographic data:

- We need standardized geographical names to exist
- We need such a list to be authoritative
- We need such information to be available before the onset of a crisis
- We need information to be discoverable
- We need the data to be free to all parties involved in humanitarian response



#### What if...

# Standardized geographic names are not available:

- Efforts to standardize place names do not gain traction
- Different organizations/ clusters adopt different spellings, etc.
- Time and resources are then wasted cleaning non-matching data
- OCHA struggles to piece together the "bigger picture"

Abdullah	1	5		Abd Allah	ND35140001 SU1708 Sheiria
Abgaragil		5	ACF	Abgragel	NC35010008 SU1706 Nyala
Abkhamsa Shakshoko		5	GPS Points UNMIS Damazin Office May2007	El Gazira	NC36040074 SU0204 El Roseires
Absineth		5	UNJLC/MSF-	Abu Sneit Fal	ND35090009 SU1302 El Fasher
Abu Ajura		3		Abu Ajala	NC35010012 SU1706 Nyala
Abu Dangal		5	NGOs	Abu Dangal	ND35140005 SU1708 Sheiria
Abu Delieg	Abu Dylek	3	Security A/Assessment/VPI	Abu Delek	ND35100001 SU1302 El Fasher
Abu Duweimat		5		Umm Dwemat	ND35140184 SU1708 Sheiria
Abu el Fa		5		Abu Al Fahl	NC35050002 SU1702 Buram
Abu Gabra	Abu Jabir	3		Abu Jabra	NC35020012 SU1704 Ed Daein
Abu Gau Hila		5	VPI	Abu Gau Al Hillet	ND35060003 SU1302 El Fasher
Abu Gebiha	Abu Jubaiyah	2	Georef	Abu Jibaiha	NC36010003 SU1801 Abu Jubaiyah
Abu gedaf		5	GPS Points UNMIS Damazin Office May2007	Abu Gudaf	NC36040005 SU0204 El Roseires
Abu Guya		5		Abu Guja	ND34080003 SU2304 Kulbus
Abu Hashim	Abu Hasheema	5	UNMAS	Umm Hashima	NC36010005 SU1801 Abu Jubaiyah
Abu kartod		5	GPS Points UNMIS Damazin Office May2007	Abu-katot	NC36030004 SU0204 El Roseires
Abu Krenka		3	Merlin	Abu Karinka	NC35020016 SU1701 Adila
Abu Kulei		5		Abu Kulaywat	ND35140009 SU1305 Umm Keddada
Abu Matarig		5	OCHA	Abu Matarig	NC35060004 SU1704 Ed Daein
Abu Matarig		5	OCHA	Abu Matarog - Dinka Cam	NC35060006 SU1704 Ed Daein
Abu Mina Ardeiba		5		Abu Mina	ND34110004 SU2301 El Geneina
Abu Odham		's	Adam - OCH	Abu Odam	ND35110004 SU1305 Umm Keddada
Abu Qulay		5	1100111	Abu Gileiha	ND35140007 SU1305 Umm Keddada
Abu Qussa		5		Abu Qussah	NC35060007 SU1702 Buram
Abu Rumeil		3		Abu Rumayl	ND34080005 SU2304 Kulbus
Abu Sella		5		Abu Selala	NC35010023 SU1706 Nyala
Abu Sharbak		5	VPI	Um Sherbak	ND35060206 SU1304 Mellit
Abu shendi		5	GPS Points UNMIS Damazin Office May2007	Abu-shiendi El Azaza	NC36040008 SU0204 El Roseires
Abu Shota	Abu Shatt	5		Abu Saida	NC35020020 SU1704 Ed Daein
Abu Shugeira	Eshbora	3	Medair	Abu Shajeira	ND34110005 SU2304 Kulbus
Abu Sorog	Abu Saroug	5	UNSECOORD 3	Abu Surug	ND34110008 SU2304 Kulbus
Abu Sufia		3	OCHA	Abu Sufyan	NC35020022 SU1305 Umm Keddada
Abugga		5	GPS Points UNMIS Damazin Office May2007	Abagona	NC36040010 SU0205 Geissan
Abungoro		5	UNMAS Feb08	Abang Kharu	NC36110003 SU0203 El Kurumuk
Abusda	Abu Saida	5	VPI, UNSECOORD, OCHA	Abusaida	NC35020026 SU1704 Ed Daein
Ad Du'avn	Ed Da'en	4	,	Al Deain	NC35020032 SU1704 Ed Daein
Adam Bosh	Lu Du Cii	5		Adam Bawsh	ND34080006 SU1303 Kutum
Adiela		3	Merlin	Adilla	NC35020028 SU1701 Adila
Afifi	El Fifi	3	HIC	Al Fifi	NC35050010 SU1702 Buram
Agalhak		4	JLC/FAO	El-galhak	NC36020023 SU2003 Renk
Agaru		5	GPS Points UNMIS Damazin Office May2007	Agaro	NC36080002 SU0205 Geissan
Agurra		5	or or onthe oriting confident office may2007	Agoura	ND34120013 SU2301 El Geneina
Ah mar		5		Ahmar	ND35050011 SU1303 Kutum
Ahmad Abd		5		Ahmad 'abd Al	NC35020031 SU1701 Adila
Aidam		5		Idan	NC35010235 SU1702 Buram

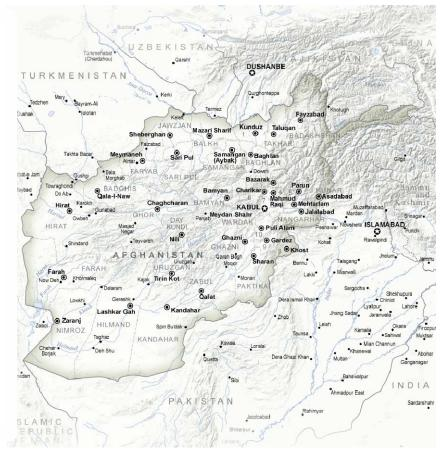
#### What we do: COD/FOD

#### Geographic data:

- Administrative boundaries
- Populated places
- Transportation infrastructure
- Water bodies, rivers, etc.
- Relief, terrain

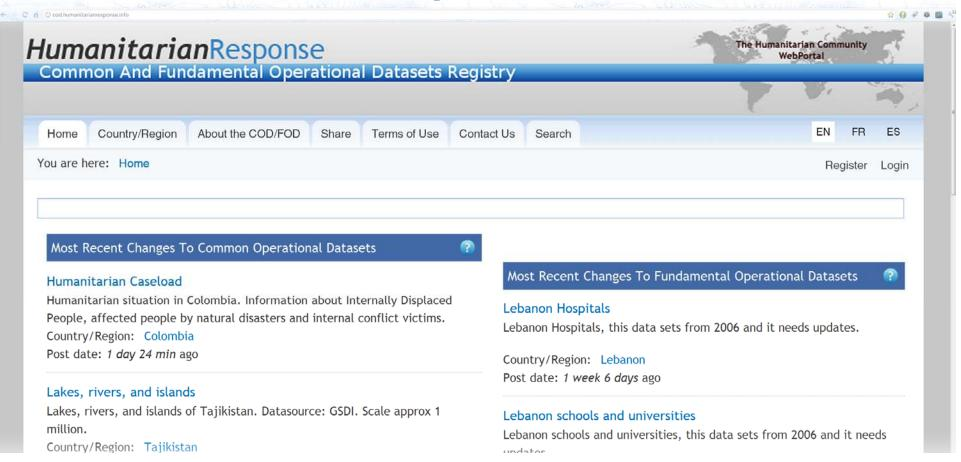
#### **Tabular data:**

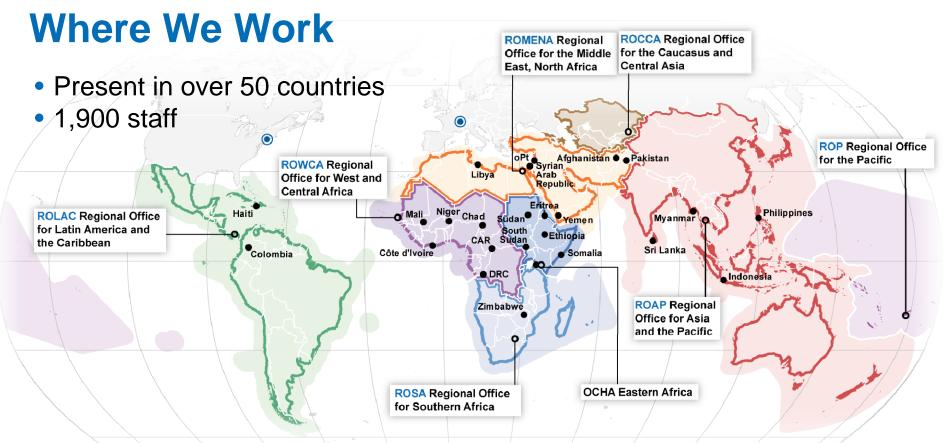
- Baseline demographic data
- Humanitarian data (affected people, displaced people, etc)



Disclaimer: The designations employed and the presentation of material on this map do not imply the expression of any opinion whatsoever on the part of the Secretariat of the United Nations concerning the legal status of any country, territory, city or area or of its authorities, or concerning the delimitation of its frontiers or boundaries. Dotted line represents approximately the Line of Control in Jammu & Kashmir agreed upon by India and Pakistan. The final status of Jammu & Kashmir has not yet been agreed upon by the parties.

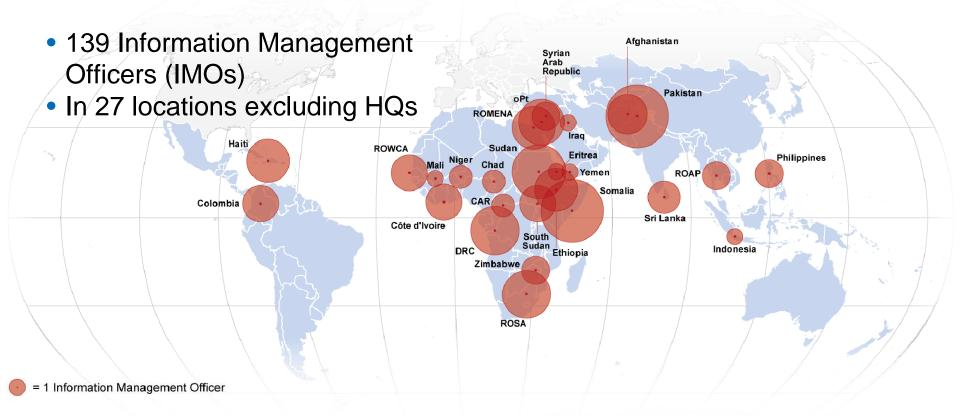
## cod.humanitarianresponse.info





Disclaimer. The designations employed and the presentation of material on this map do not imply the expression of any opinion whatsoever on the part of the Secretariat of the United Nations concerning the legal status of any country, territory, city or area or of its authorities, or concerning the delimitation of its frontiers or boundaries. The colour shades depicted define the coverage of the United Nations Office for the Coordination of Humanitarian Affairs' (OCHA) Regional and Sub-Regional Offices and do not represent boundaries or frontiers recognized by the United Nations Secretariat or OCHA. Dotted line represents approximately the Line of Control in Jammu & Kashmir agreed upon by India and Pakistan. The final status of Jammu & K ashmir has not yet been agreed upon by the Pagional Office for the Caucasus and Central Asia.

#### Where We Work



Disclaimer: The designations employed and the presentation of material on this map do not imply the expression of any opinion whatsoever on the part of the Secretariat of the United Nations concerning the legal status of any country, territory, city or area or of its authorities, or concerning the delimitation of its frontiers or boundaries. Dotted line represents approximately the Line of Control in Jammu & Kashmir agreed upon by India and Pakistan. The final status of Jammu & K ashmir has not yet been agreed upon by the parties. Final boundary between the Republic of Sudan and the Republic of South Sudan has not yet been determined.



www.unocha.org