

Economic and Social Council

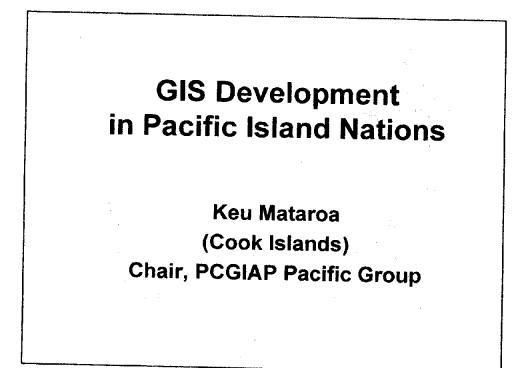
Distr. LIMITED E/CONF.92/BP.14 13 April 2000

ENGLISH ONLY

FIFTEENTH UNITED NATIONS REGIONAL CARTOGRAPHIC CONFERENCE FOR ASIA AND THE PACIFIC Kuala Lumpur, 11-14 April 2000 Item 9 of the provisional agenda*

GIS DEVELOPMENT IN PACIFIC ISLAND NATIONS

^{*} E/CONF.92/INF/1

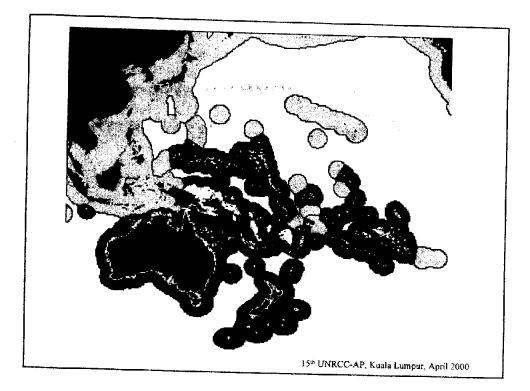


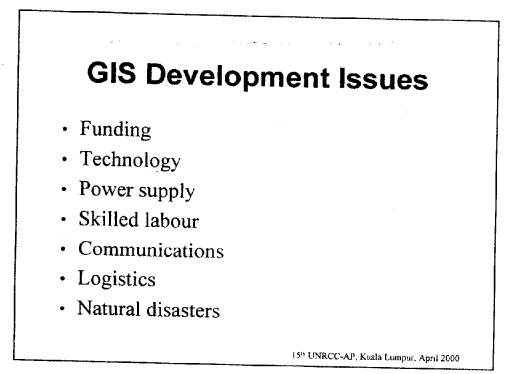
Pacific Islands Profile		
Characteristic	Ranges	<u>Cook Is</u>
Population:	2,000 - 800,000	20,000
Land area:	26km ² - 28k km ²	237km ²
EEZ area:	120k km ² - 3.5m km ²	1.8m km ²
GNP (US\$):	\$12m - \$2b	\$80m
GNP/person:	\$800 - \$5,000	\$4,200
Aid % GDP:	2% - 67%	13%

Countries profiled: Cook Islands. Micronesia, Fiji, Kiribati, Marshall Islands, Nauru, Niue, Palau, Samoa, Soloman Islands. Tonga, Tuvalu, Vanuatu. Source: ADB, 1988; AusAid, 1998; most data 1994 – 1997.

15th UNRCC-AP, Kuala Lumpur, April 2000

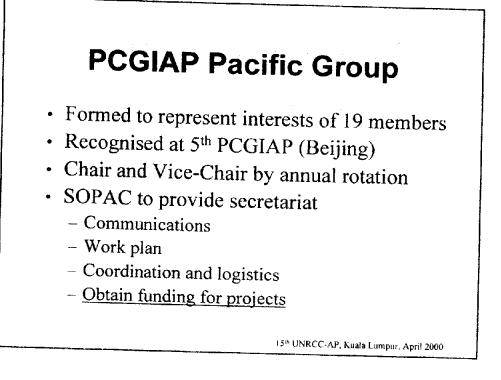
1






PCGIAP Pacific Workshop

- Suva, 22-25 March 1999
- · Hosted by Fiji
- Sponsored by Australia
- 15 countries (from 19 invitations)
- · Presentations on PCGIAP, GIS, geodesy
- Technical visits to Fiji & regional agencies
- Discussions on development needs



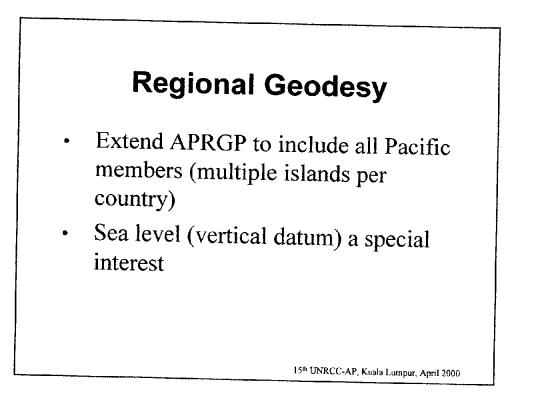
South Pacific Applied Geoscience Commission

- · Independent, intergovernmental, regional
- Based in Suva
- 54 staff
- \$10 million p.a. (members & supporters)
- Managed by representative Council
- Projects include environmental science, disaster management, energy, water supply





- Undertake a comprehensive survey of GIS development needs
- Design a major regional capacity building program
- Seek funding to implement the program !



Remote Sensing Data Library

• Identify existing imagery

- Develop a Pacific data library
- Negotiate update arrangements