

Framework for Development of Environment Statistics Expert Group Meeting United Nations New York 8-10 November 2010





Units for environment statistics and their classification

statistics for informed

decision making

Michael Vardon Australian Bureau of Statistics

Jeremy Webb African Climate Policy Centre UN Economic Commission for Africa





Issue for FDES

Tension

- Cover and integrate everything in a very complex system
- Provide a simple explanation and a short list of data items that should be collected by countries

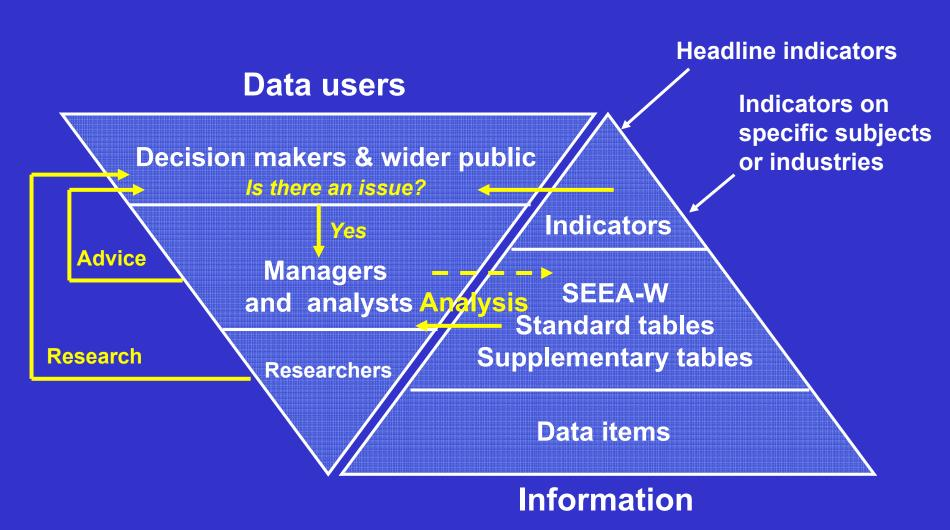


Units as a key concept in environmental statistics

Agents in the economy

- People, businesses, government, households, etc
- Enterprises and establishments
 Elements of the environment
- Land (wetlands, grassland, forests, agricultural land, urban land, water (rivers, lakes, groundwater), species, sub-surface minerals and so on.
- Human settlements and land covers

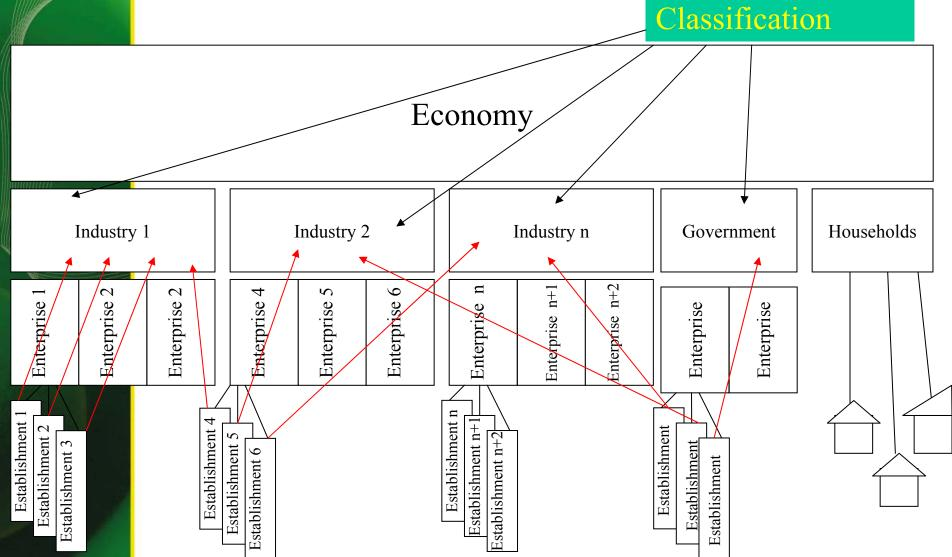
Audiences for information: indicators, accounts and data





Units and industry classification

International
Standard Industrial
Classification





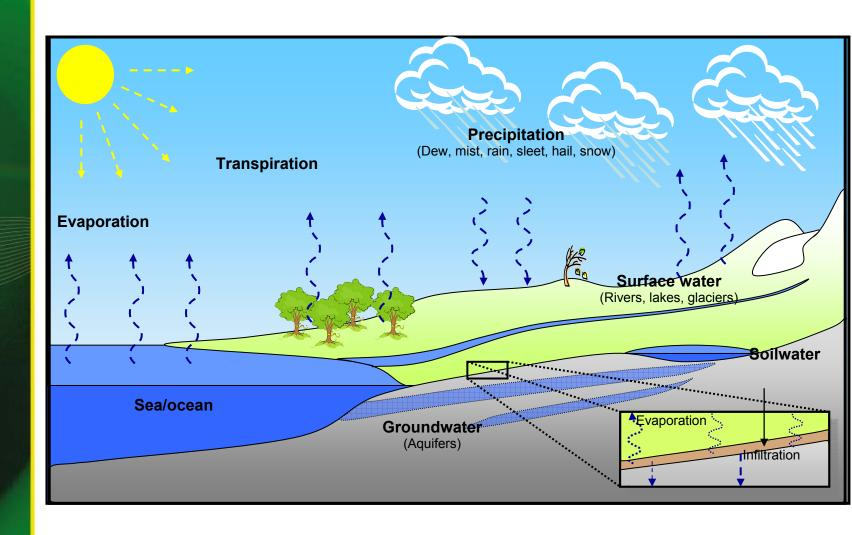


Characteristics of economic units

- 1. Identification code
- 2. Location
- 3. Industry (ISIC)
- 4. Type of economic organisation
- 5. Type of legal organisation
- 6. Size (e.g. by number of employees)



Units of the environment: water





Units of the environment: water, cont.

Surface water bodies

- Lakes
- Rivers and streams
- Wetlands
- Glaciers
- Snow and ice
- Artificial reservoirs

Aquifers

- Unconfined aquifer
- Confined aquifer

Soil water

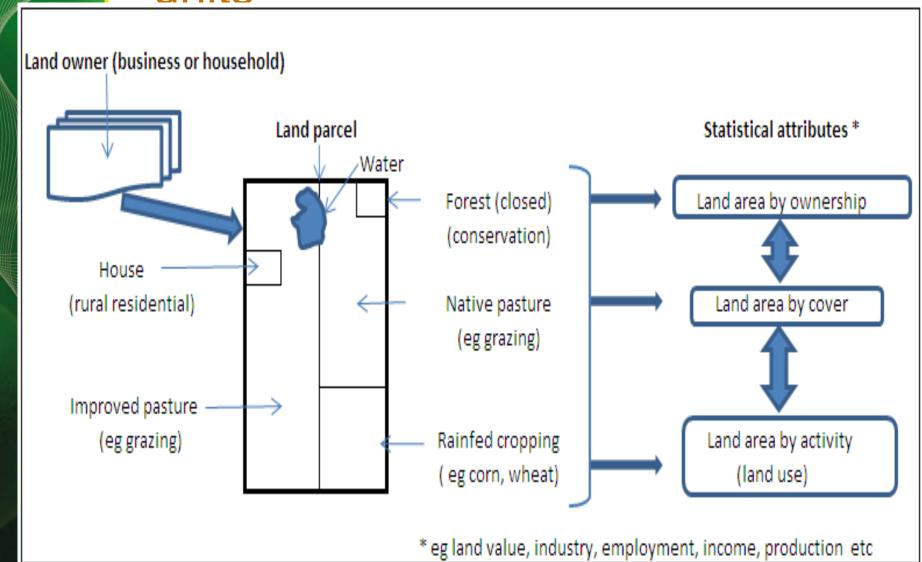


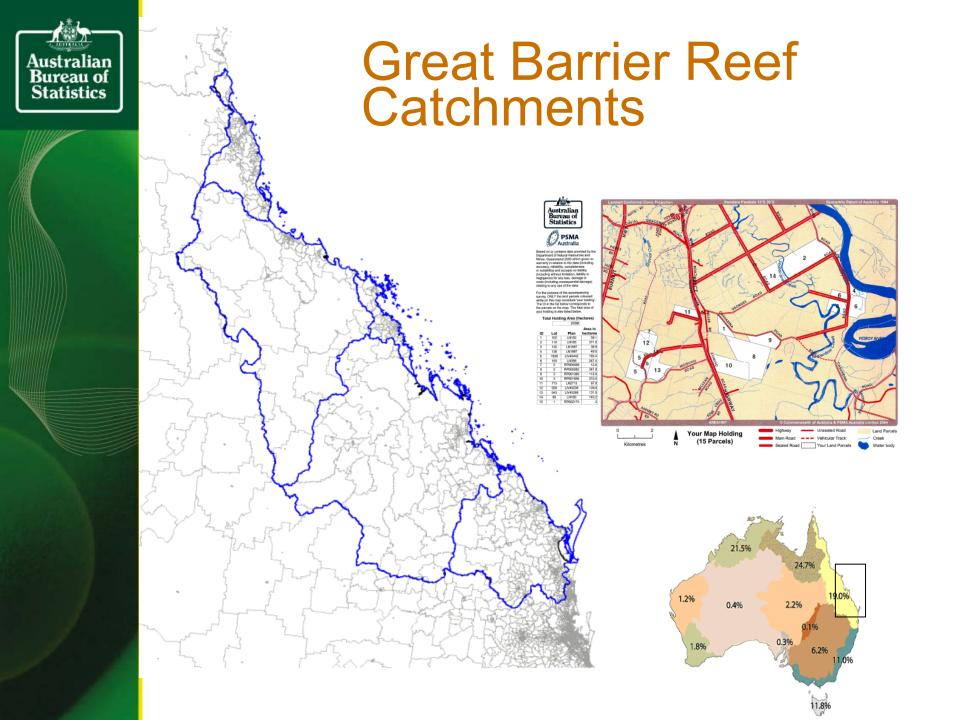
Characteristics of inland water bodies

- 1. Name
- 2. Identification code
- 3. Location
- 4. Type of water body (e.g. lake)
- 5. Organisation(s) responsible for management
- 6. Physical characteristics (e.g. saltwater, freshwater, size in area or volume)



Linking statistical units to land and the characteristics of the units





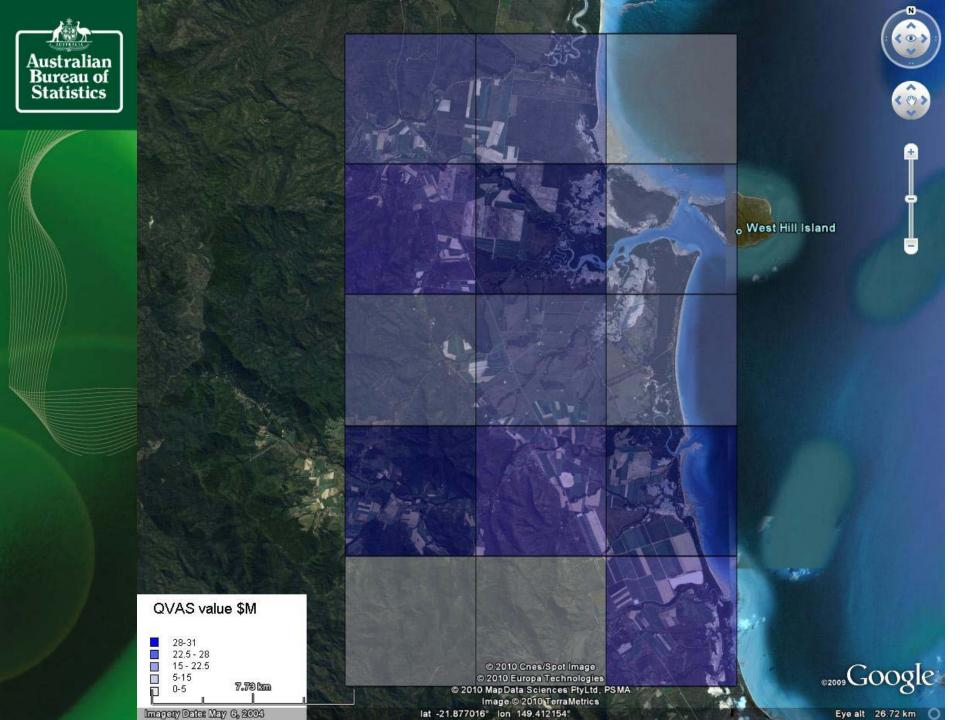


Mapinfo Saved Objects

Description	E4
Total_Area	2500 HA
QVAS_Num_Parcels	87
QVAS_Value	\$23M
QVAS_Land_Use_Agriculture	35%
QVAS_Land_Use_Retail_Wholesale	2%
QVAS_Land_Use_Transport_Storage	2%
QVAS_Land_Use_Industrial	17%
QVAS_Land_Use_Residential	3%
QVAS_Land_Use_Rural	41%
ABS_Ag_Ind_Turnover_Range	\$12-28M
ABS_Non_Ag_Ind_Turnover_Range	\$1-3M
ABS_Business_Count	21
ABS_GVIAP	\$5M
ABS_VACP	\$13M
ABS_Volume_Of_Water_Applied	3 ML
CCEE_Avg_Temp	5-25 deg
CCEE_Rainfall	180mm/yr
GA_Dry_Land_Cropping_Area	6%
GA_Grazing_Mod_Pasture_Area	14%
GA_Grazing_Native_Veg_Area	7%
GA_Rural_Residential_Area	4%
	E 4 0/
GA_National_Parks_Area	51%
GA_National_Parks_Area GA_Intensive_Uses_Area	11%
GA_Intensive_Uses_Area	11%

© 2010 Cnes/Spot Image Image © 2010 TerraMetrics © 2010 MapData Sciences FtyLtd, PSMA Image © 2010 DigitalGlobe

Carmila







- A statistical unit is the entity about which information is sought and for which statistics are ultimately compiled.
- Economic units are well established
- Environmental units have only been defined for inland waters
- Need to identify and classify environmental units for other terrestrial, marine and atmospheric environments.
- For the purposes of collecting and compiling environment statistics it is important to have frames for relevant environmental units and relevant economic units