



中华人民共和国国家统计局
National Bureau of Statistics of China

SDG 监测的新数据源

New Sources of Data for SDG Monitoring

International Workshop on Sustainable Development Goal Indicators
Beijing
28 June 2018

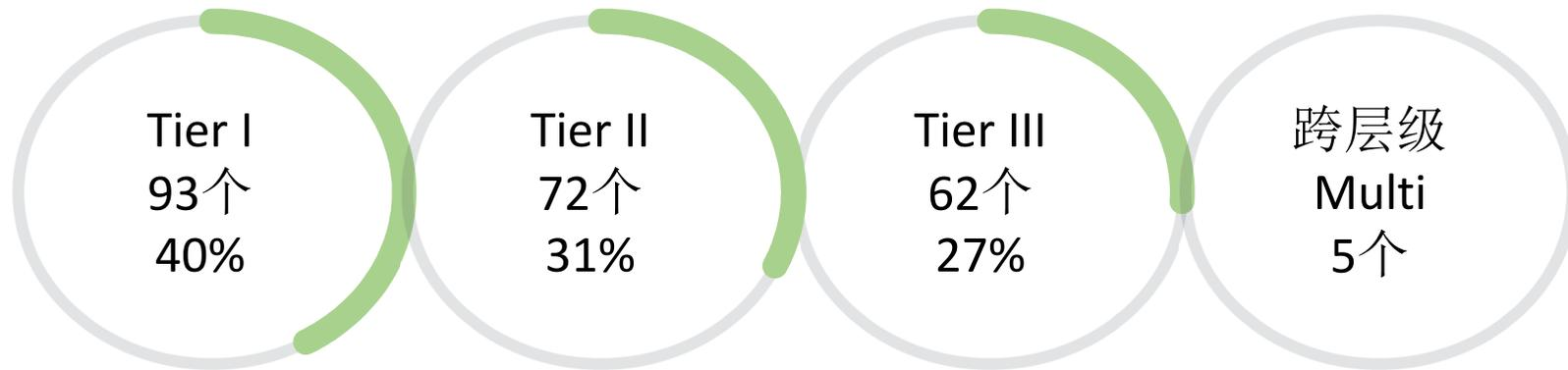
侯立本 Hou Liben
Principal Program Officer
National Bureau of Statistics of China
houlb@stats.gov.cn



富有雄心 覆盖广泛的可持续发展目标 Forward Looking and Ambitious SDGs



现有指标数据难以满足需求。
The existing data sources cannot meet the demand.



新的数据源—地理信息 New Data Source—Geographic Information





中华人民共和国国家统计局
National Bureau of Statistics of China

地理空间信息工作组(IAEG-SDGs: WGGI)



**UNITED NATIONS
WORLD GEOSPATIAL
INFORMATION CONGRESS**

Deqing, Zhejiang Province, China
19-21 November 2018

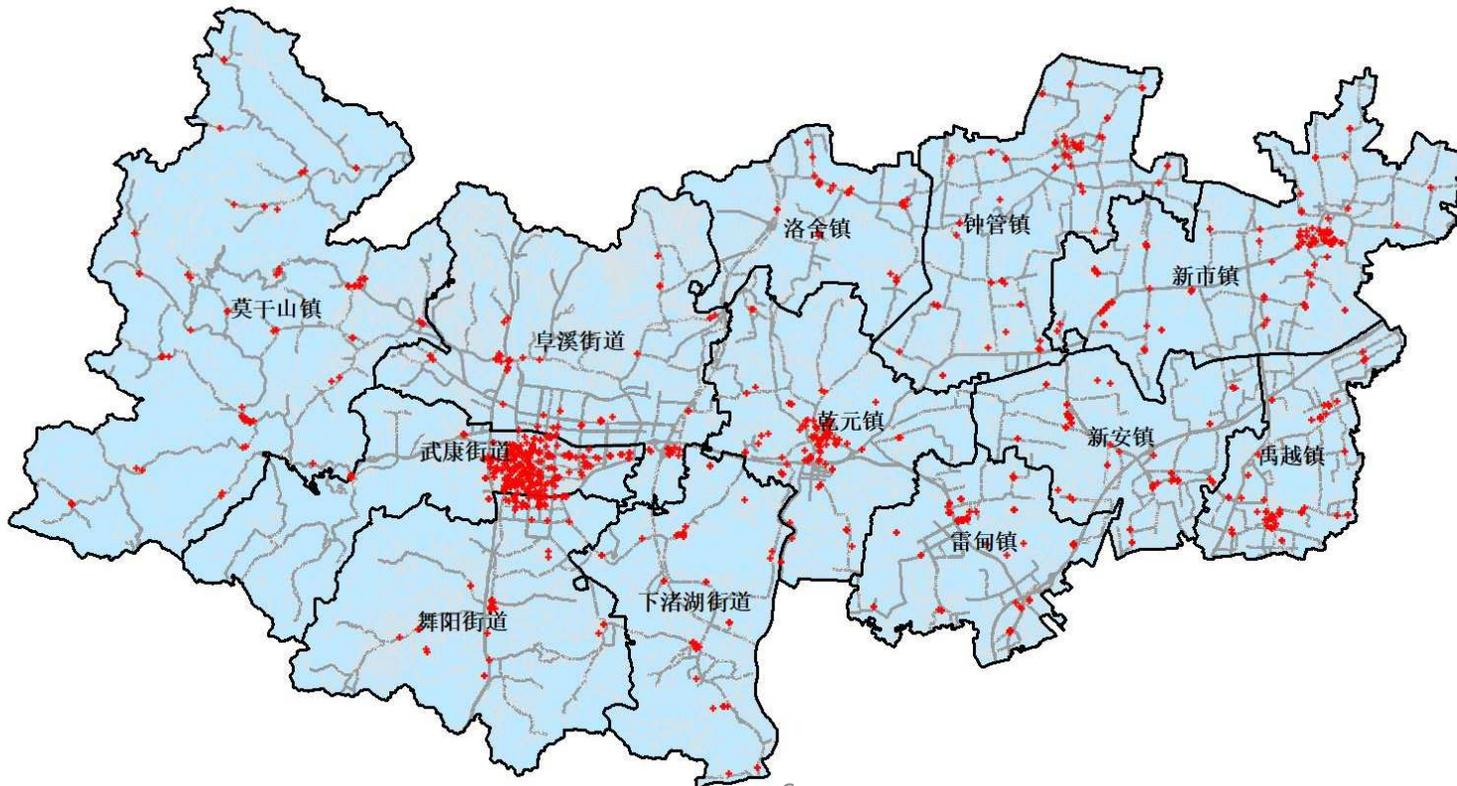




9.1.1 居住在全季公路2公里以内的农村人口的比例 9.1.1 Proportion of the rural population who live within 2 km of an all-season road

道路与人口分布图

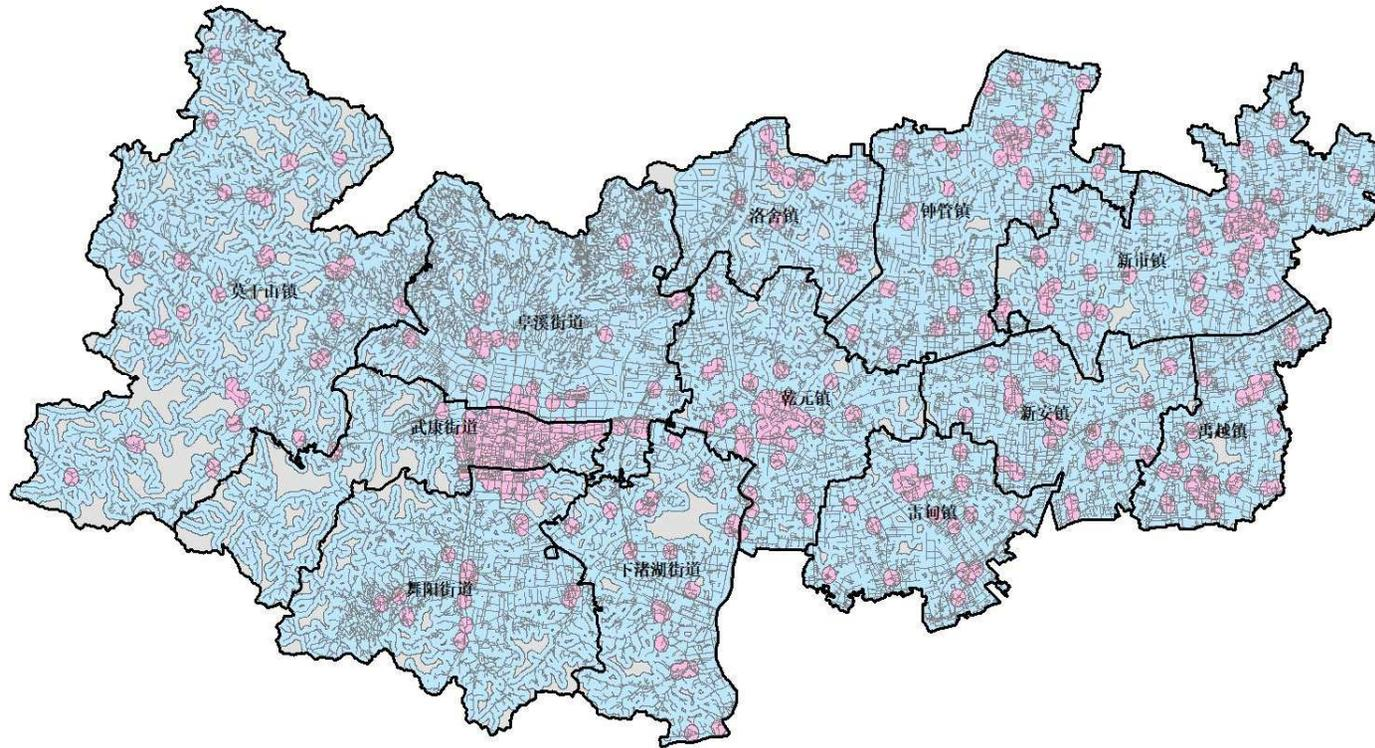
Road and Population Distribution Diagram





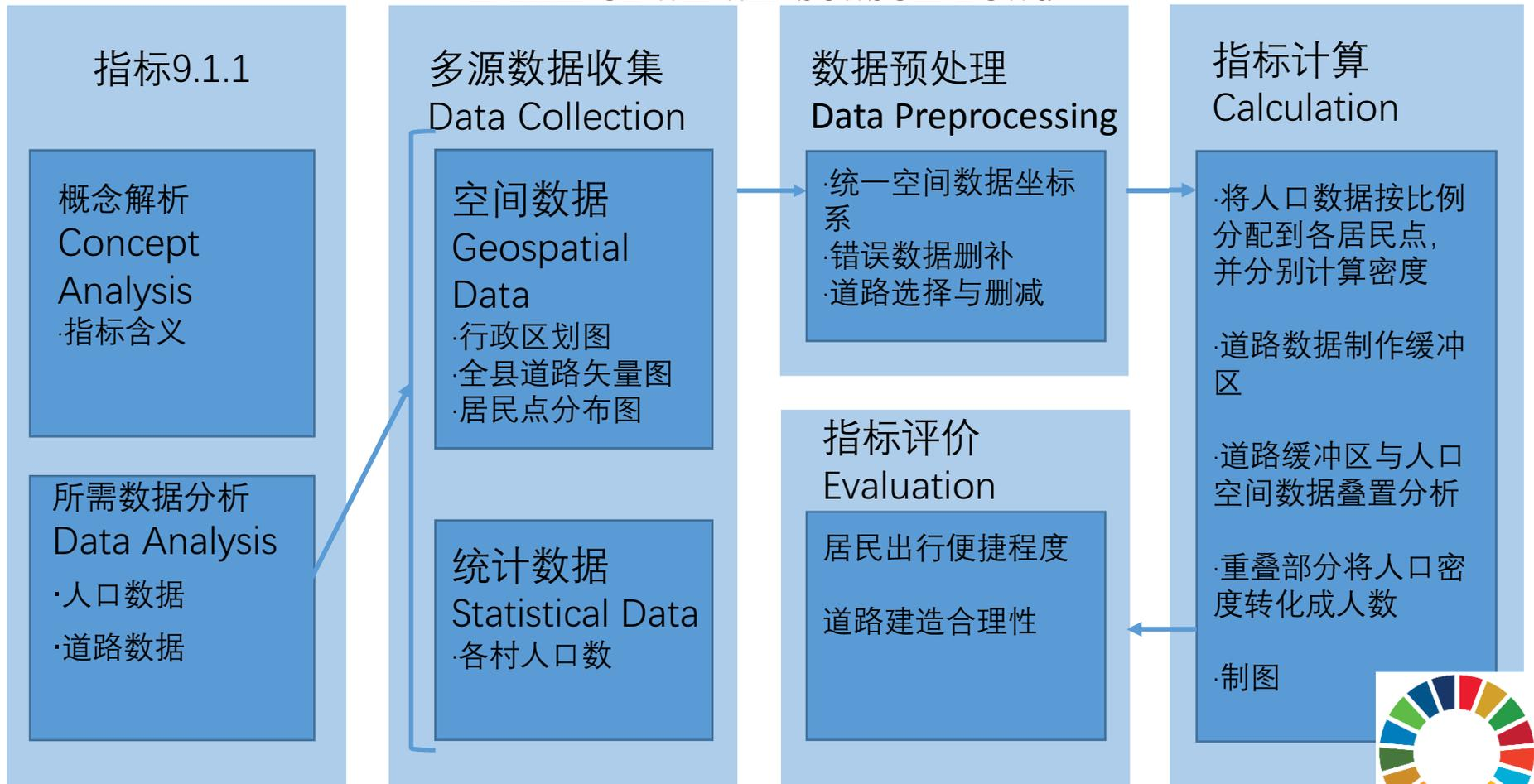
9.1.1 居住在全季公路2公里以内的农村人口的比例 9.1.1 Proportion of the rural population who live within 2 km of an all-season road

分析结果图 Analysis Result Diagram



9.1.1 居住在全季公路2公里以内的农村人口的比例

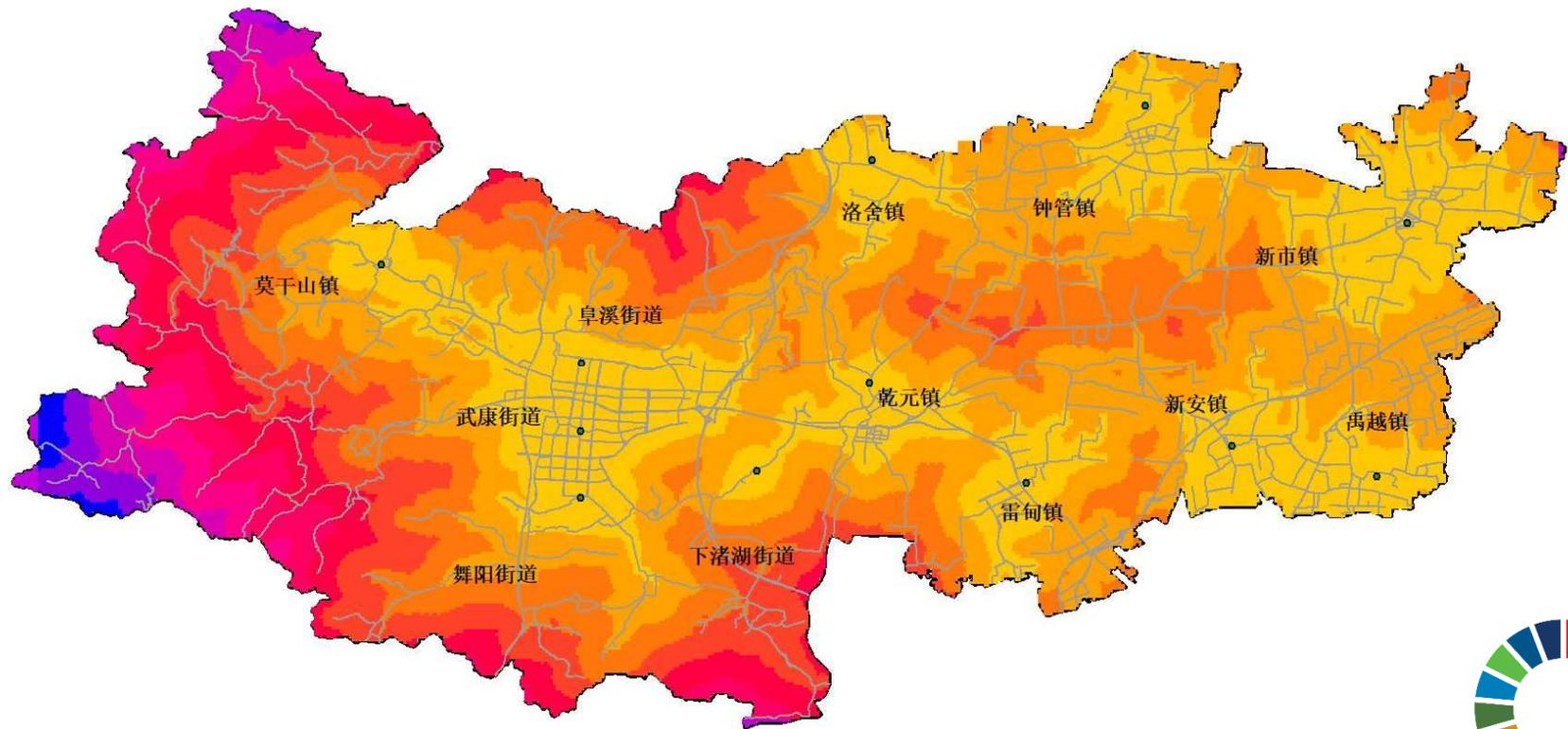
9.1.1 Proportion of the rural population who live within 2 km of an all-season road





9.1.1 居住在全季公路2公里以内的农村人口的比例 9.1.1 Proportion of the rural population who live within 2 km of an all-season road

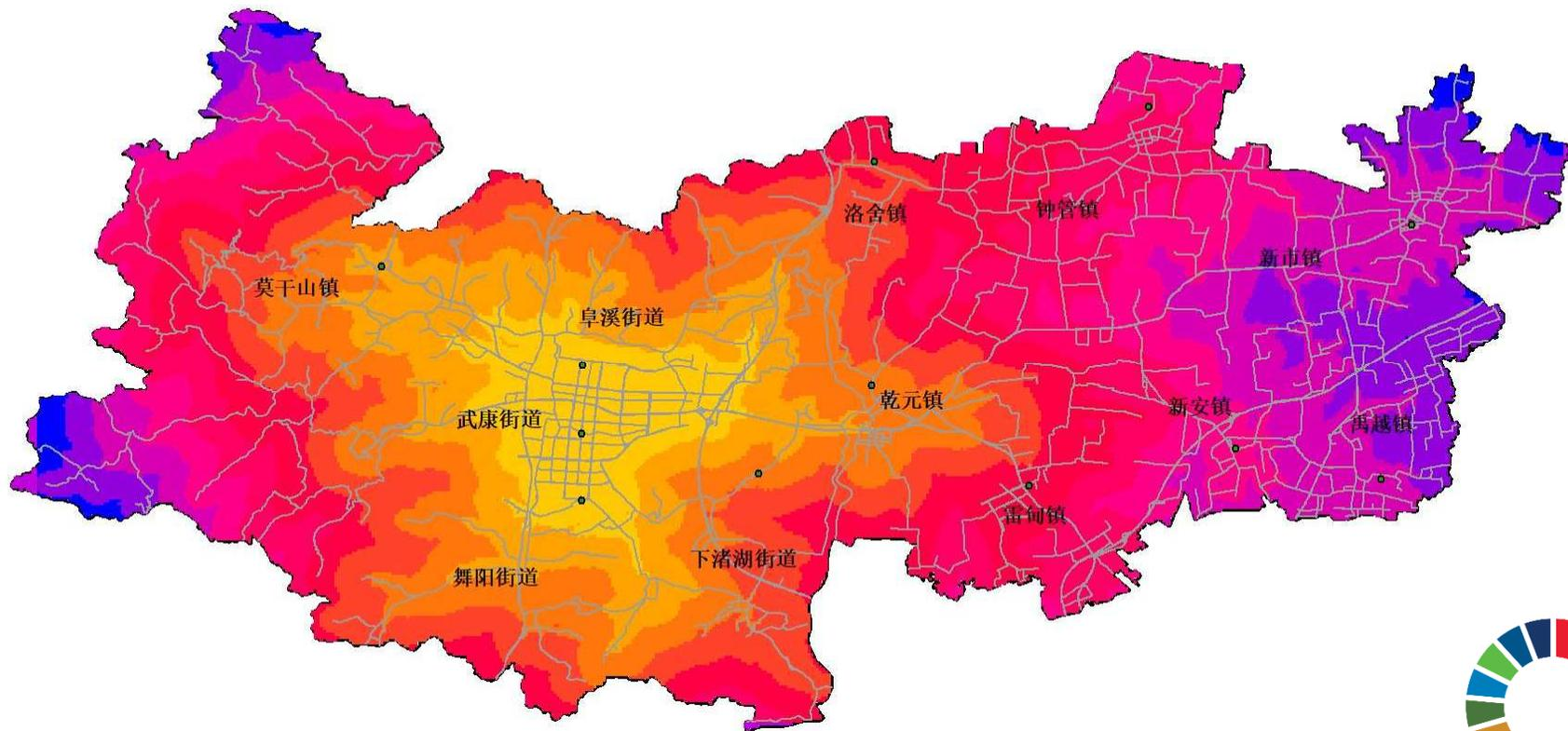
交通可达性 Transportation Accessibility





9.1.1 居住在全季公路2公里以内的农村人口的比例 9.1.1 Proportion of the rural population who live within 2 km of an all-season road

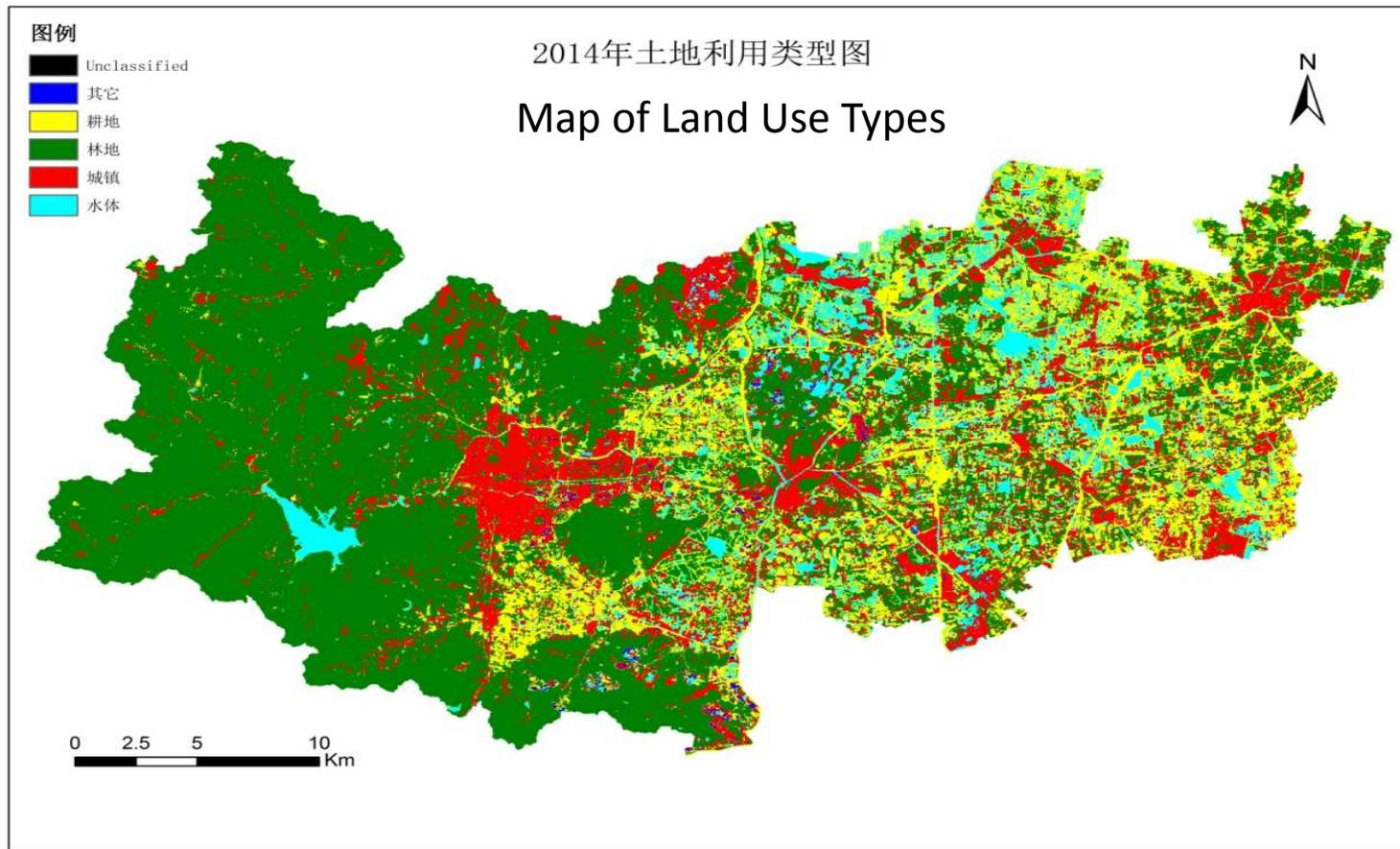
单中心等时圈 Isochrone





15.3.1 已退化土地占土地总面积的比例

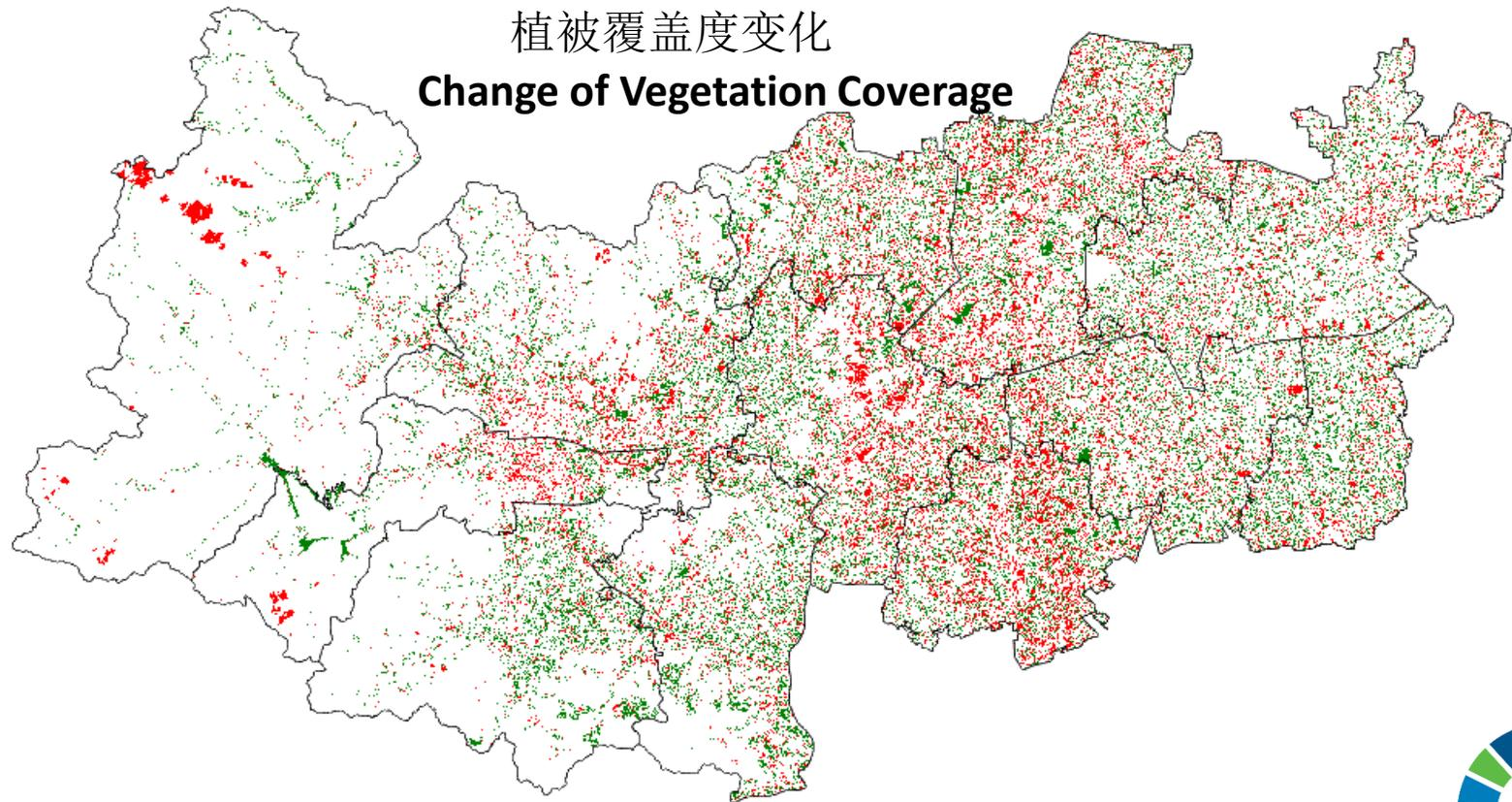
15.3.1 Proportion of land that is degraded over total land area





15.3.1 已退化土地占土地总面积的比例

15.3.1 Proportion of land that is degraded over total land area

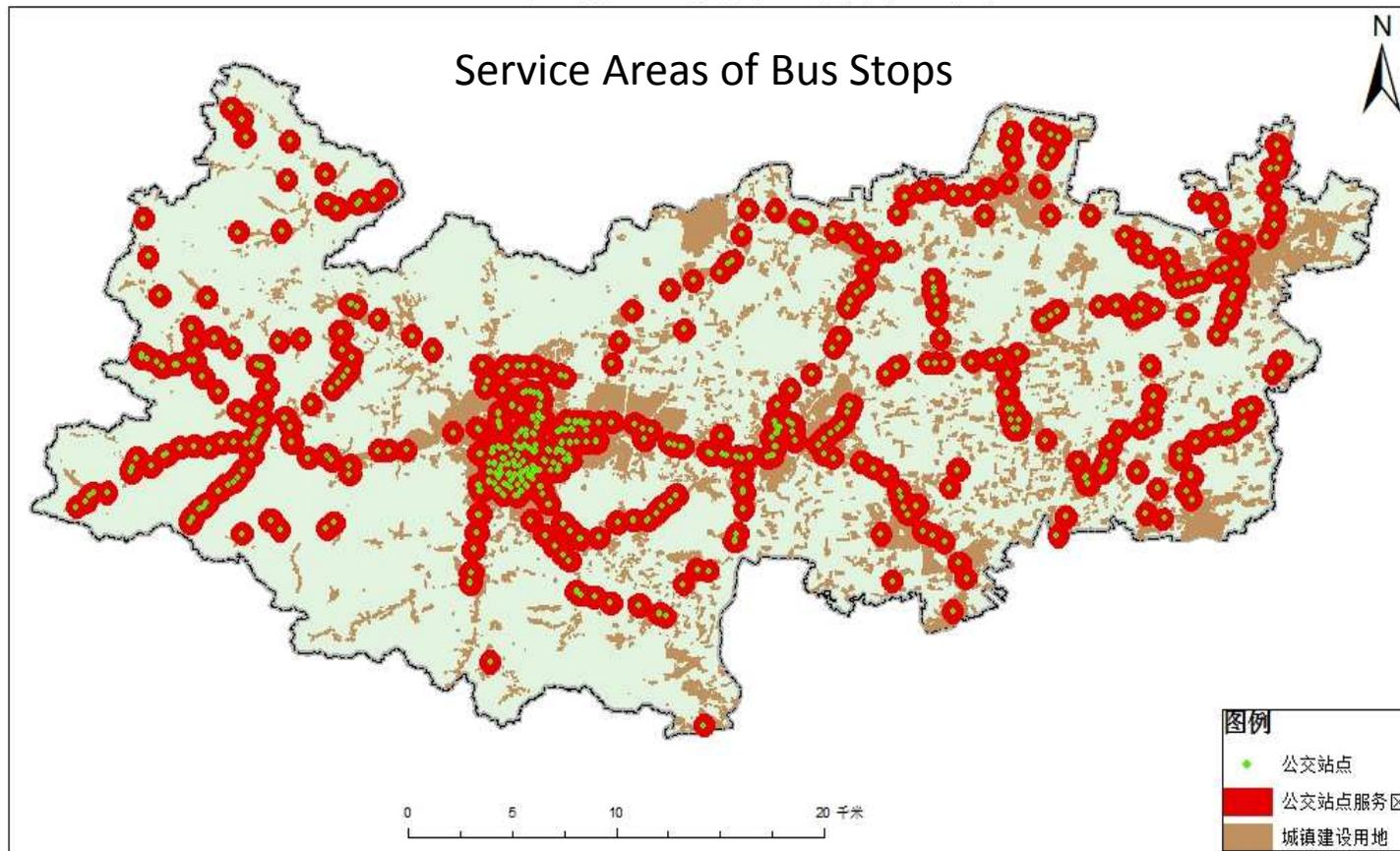




11.2.1 可便利使用公共交通的人口比例

11.2.1 Proportion of population that has convenient access to public transport

德清县公交站点服务范围

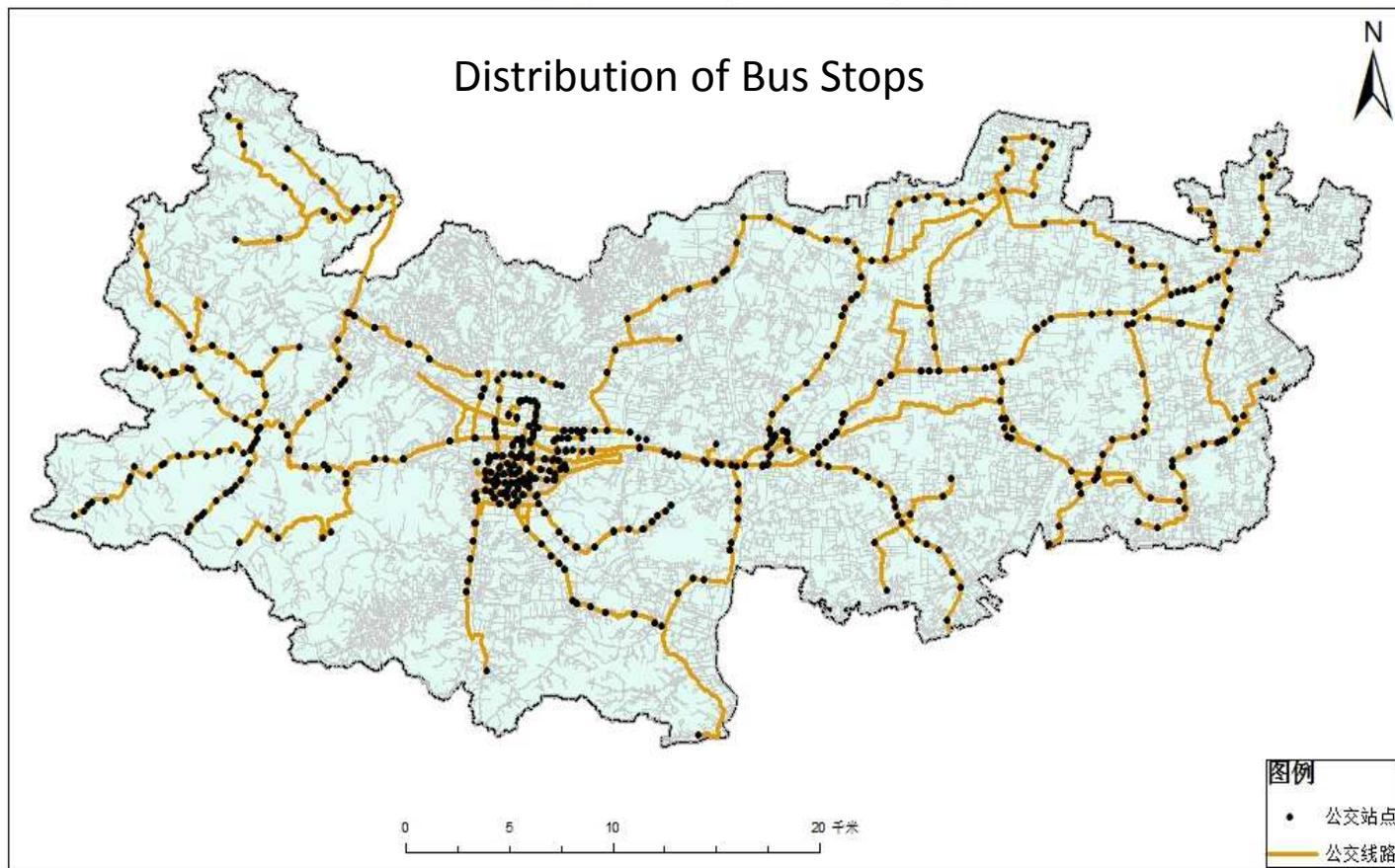




11.2.1 可便利使用公共交通的人口比例

11.2.1 Proportion of population that has convenient access to public transport

德清县公交线路及站点分布图

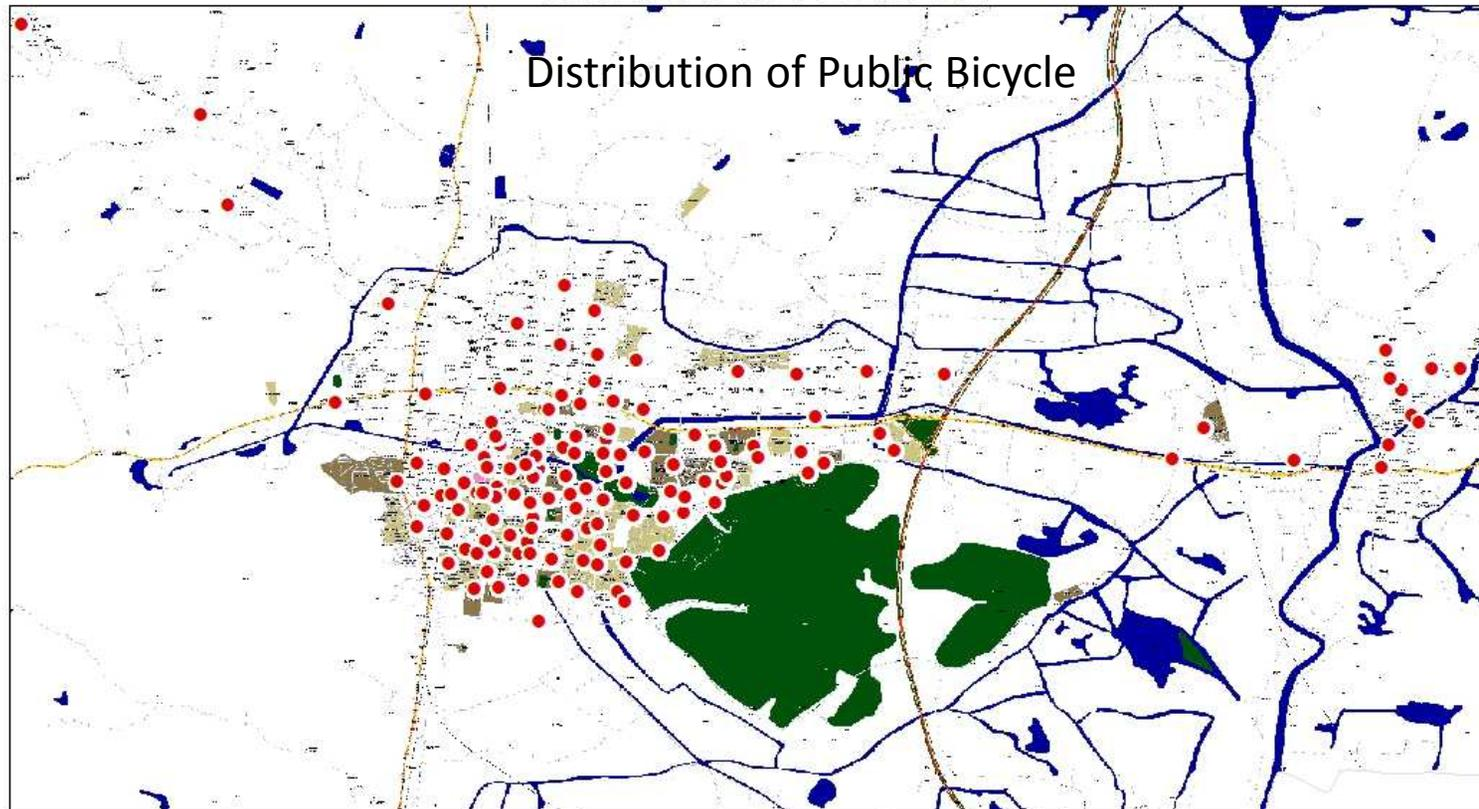




11.2.1 可便利使用公共交通的人口比例

11.2.1 Proportion of population that has convenient access to public transport

德清县公共自行车空间分布图






11.2.1 可便利使用公共交通的人口比例

11.2.1 Proportion of population that has convenient access to public transport

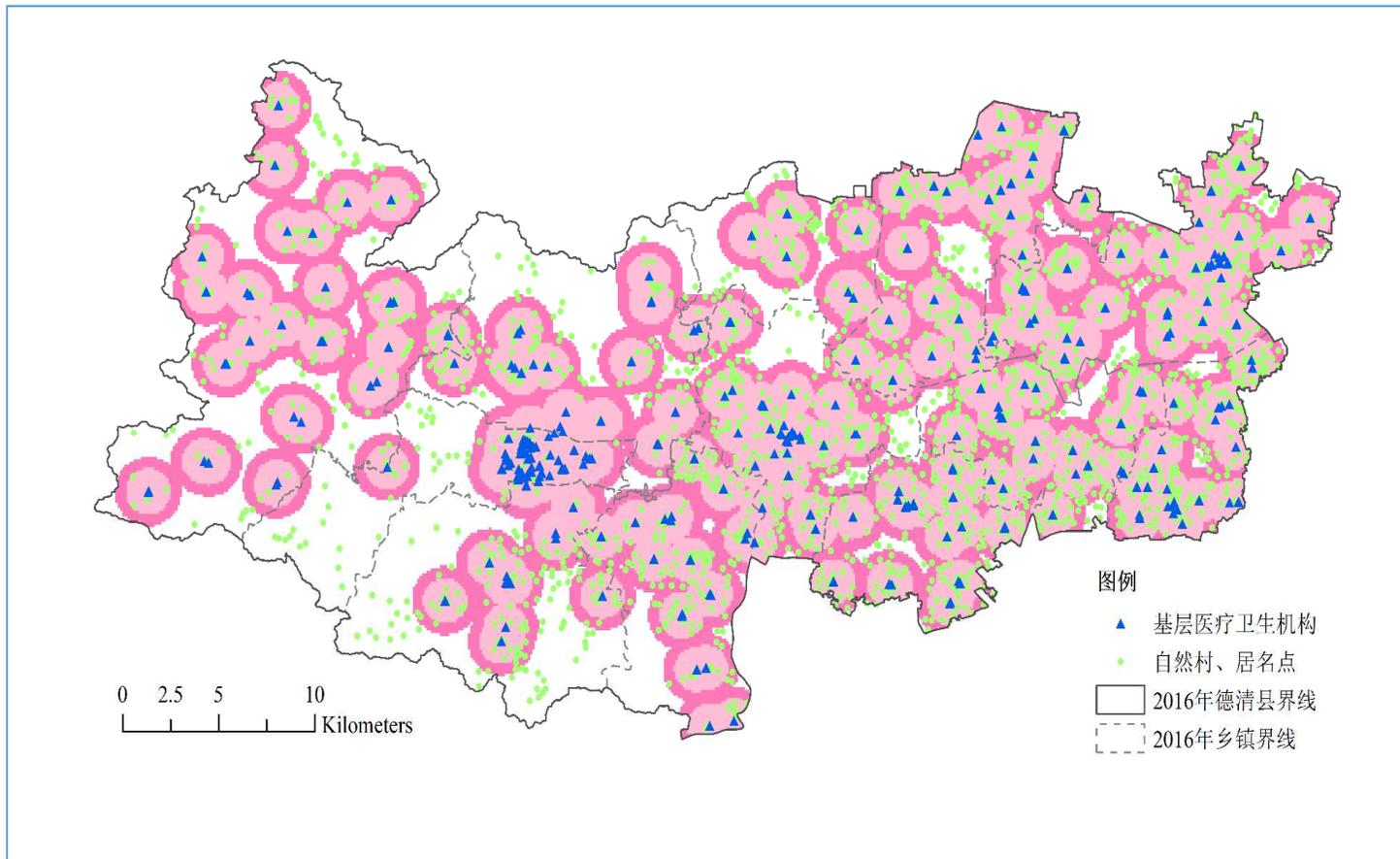
德清县校车服务范围





3.8.1 基本保健服务的覆盖面

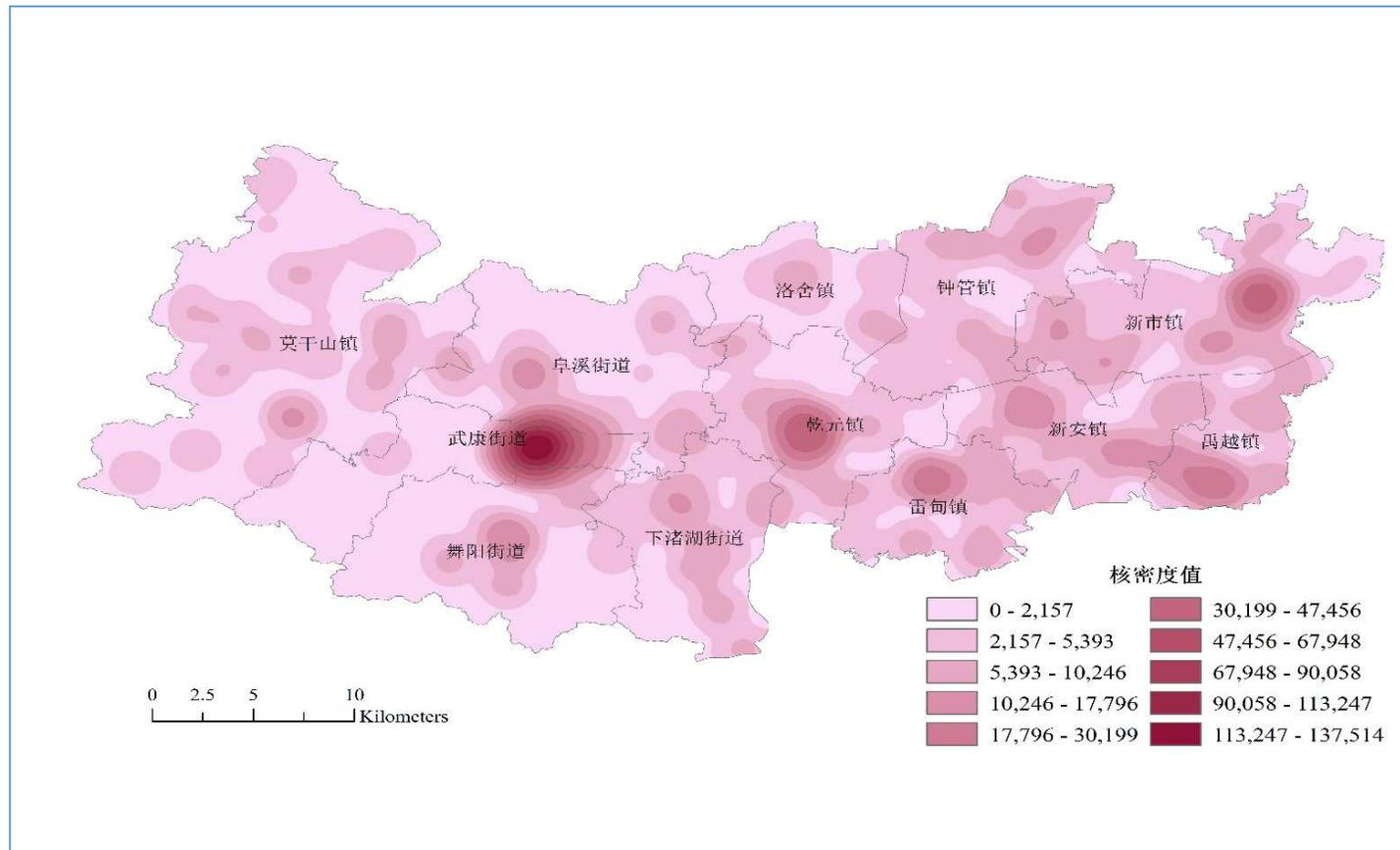
3.8.1 Coverage of essential health services





3.8.1 基本保健服务的覆盖面

3.8.1 Coverage of essential health services





谢谢!
Thank you!

