Applications of Earth Observations to SDG Monitoring in Japan

13th Meeting of the IAEG- SDGs
Data innovations and initiatives for SDGs
9 November, 2022

ARAKAKI Maki

Section Chief for International Statistical Affairs,

Office of Director-General for Policy Planning on Statistical Standards MIC (Ministry of Internal Affairs and Communications), Japan





Earth Observations for SDG Monitoring

2030 Agenda for Sustainable Development

Follow up and review

76. We will support developing countries, particularly African countries, least developed countries, small island developing States and landlocked developing countries, in strengthening the capacity of national statistical offices and data systems to ensure access to high-quality, timely, reliable and disaggregated data. We will promote transparent and accountable scaling-up of appropriate public-private cooperation to exploit the contribution to be made by a wide range of data, including earth observation and geospatial information, while ensuring national ownership in supporting and tracking progress.





Public-Private Cooperation for the Use of Earth Observations

Master Plan Concerning the Development of Official Statistics (Cabinet Decision on 6 June, 2018)



"Industry-Government-Academia Partnership Meeting for Promotion of the Use of Big Data" (launched on 23 May, 2018)

- Share best practices and solutions to various issues related to the use of big data
- Promote mutual utilisation of the data among ministries, local governments, private companies, etc.



Working Group on Validation of Grid Square Moving Population (launched on 12 Nov. 2018)


Working Group on Validation of Methods of Using Observation Data (launched on 30 Sep., 2020)



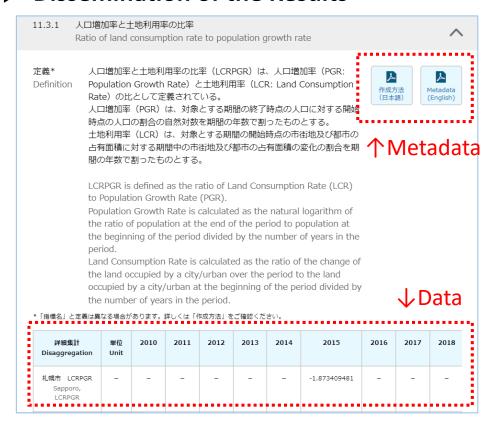


Monitoring Indicators Using Earth Observations (1)

- 11.3 By 2030, enhance inclusive and sustainable urbanization and capacity for participatory, integrated and sustainable human settlement planning and management in all countries
- 11.3.1 Ratio of land consumption rate to population growth rate
- **▶** Publication of the Report of the WG



▶ Dissemination of the Results








Monitoring Indicators Using Earth Observations (2)

15.4 By 2030, ensure the conservation of mountain ecosystems, including their biodiversity, in order to enhance their capacity to provide benefits that are essential for sustainable development

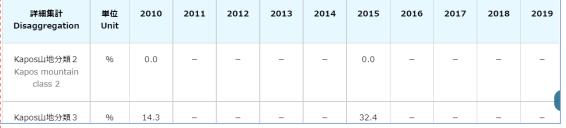
15.4.2 Mountain Green Cover Index

▶ Publication of the Report of the WG



▶ Dissemination of the Results









Application of Earth Observations for SDG Monitoring

Industry-Government-Academia Partnership Meeting for Promotion of the Use of Big Data "Directions for Further Use of Big Data toward Policy Improvements" (2 June, 2022)

Keys to promoting the use of big data

- (1) Conduct experimental estimation using big data and share the results for validation and improvement via feedback
- (2) Extend the use of big data such as earth observations that are already used for some official statistics
- (3) Make use of outsiders' opinions, agile development, and a needs-driven approach
- (4) Use the partnership to enhance collaboration between industry, government, and academia





- Industry-Government-Academia Partnership Meeting for Promotion of the Use of Big Data https://www.soumu.go.jp/main_sosiki/kenkyu/big_data/index.html (Only in Japanese)
- Validation of SDG Indicator 11.3.1 (Ratio of land consumption rate to population growth rate)
 https://www.soumu.go.jp/main_content/000837974.pdf
- Validation of SDG Indicator 15.4.2 (Mountain Green Cover Index)
 https://www.soumu.go.jp/main_content/000763968.pdf
- Japan SDGs Action Platform, SDGs Indicators
 https://www.mofa.go.jp/mofaj/gaiko/oda/sdgs/statistics/index.html

