Metadata Workshop 22-24 January, 2019

Information Communication and Electronic Data Dissemination

Eleni Kebede IST Directorate January,2019



IST Roles

- Facilitate the communication

- Networking and infrastructure building in the main office and among the branch office.
- Facilitate the Dissemination

Data Dissemination Tools

Electronic

- CD-ROM (Micro data dissemination toolkit)
- Web Site
- Ethioinfo
- Country Stat
- IMIS

Hard copy

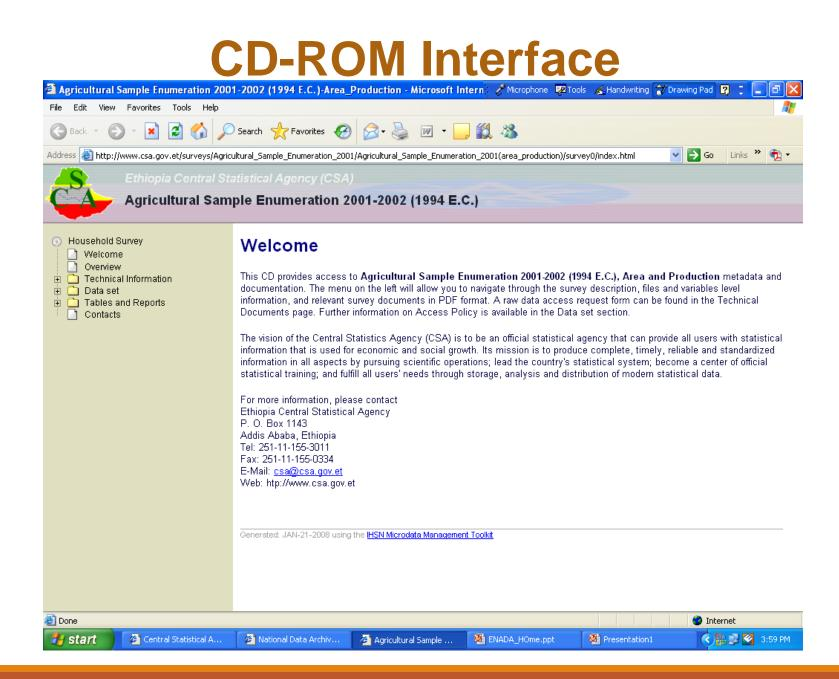
- Publication (Hard copy)

Electronic Data Dissemination

CD-Rom Dissemination We have more than 120 surveys prepared with CD

The CD contain

- Metadata of the survey
- Technical document used to conduct the survey
- Survey Report



Web Site interface

	st Ethiopi 🜒 🗙 🛛 🕂	
www.csa.go	v.et	⊘ ☆
ማሪከላዊ ስታ	ትስቲክስ ኤጀንሲ	FISTICAL AGENCY
HOME ABOUT US OF	RGANIZATION ▼ REPOSITORY ▼ CENSUS ▼ SURVEY REPORT RETAIL PF	RICE ATLAS PRICE INDEX 🔻
Activities of CSA	• Welcome to the Central Statistical Agency of	National Poverty head count indices in 2010/2011 29.6%
Statistics For Results(SFR)	†	 Rural Poverty head count indices in 2010/2011 30.4%
National Statistics- Abstract(2003-15)	Ethiopia The CSA is responsible for the statistical data generation related to the socio-economic	Urban Poverty head count indices in 2010/2011 25.7%
Links of Related Organization	condition of the country. For this, the CSA conducts, produces, disseminates and administers data generated from surveys and censuses in Ethiopia.	 National Poverty head count indices in 2015/2016 23.5%
EthioInfo	Vision	Rural Poverty head count indices in
IMIS Integrated Management Information System	The vision of the Central Statistics Agency (CSA) is to be a center of excellence in providing official statistics that can be used as an input for sustainable socioeconomic development.	ዓመታዊ የስታትስቲክስ መፅሄት : ማስኤ
Recent Survey Releases	Mission	
Proclamatioin Of CSA	The mission of the CSA is to produce comprehensive, timely, reliable and standardized statistical information using scientific statistical methods; lead the country's statistical system; become a center of official statistical training; and fulfill all users' needs through	Annual Statistical Abstract CSA - Ethiopi
Data Access Polices	ICT based data archiving, analysis and dissemination system.	
	New	NATIONAL STATISTICAL

EthioInfo Dashboard

SDG indicators disseminate using Ethioinfo dashboard

Goals build on the successes of the Millennium Development Goals,

Classified in the dashboard with the following topic:-

- Demography and Economy
- Education
- Health
- Protection
- Environment

Ethioinfo Dashboard overview

<u>File Edit View History B</u>	ookmarks <u>T</u>	ools <u>H</u> elp							—	đ	×
💌 Ethiopia: ልታዩት የሚገባ (ስ‴	🞽 Inbox (4) - keleni1986@gmail.c 🗙	• Home	×	🚱 Ethiolnfo	>	< +				
\leftrightarrow > C \textcircled{a}		i www.dataforalldemo.org/d	ashboard/v1/ethio	info/ethioinfo#/				ເ ☆	1	\ ⊡	≡
	0	EthioInfo Dashb	oard								^
	SDG	DEMOGRAPHY & ECONOMY	EDUCATION	NUTRITION	HEALTH	PROTECTION	ENVIRONMENT				
	Area: Ef	thiopia ~									
	ensure t These 1 innovatio	tainable Development Goals (SDG hat all people enjoy peace and pro 7 Goals build on the successes of on, sustainable consumption, peac issues more commonly associated	the Millennium De e and justice, amo	velopment Goals	while including	g new areas such a	s climate change, ecc	pnomic inequality,			
	1	NO POVERTY	60	45.5	Proportion of		elow the poverty line	=			

Demographic Indicator

<u>F</u> ile <u>E</u> dit <u>V</u> iew Hi <u>s</u> tory <u>B</u> ookmarks	<u>T</u> ools <u>H</u> elp						-	ð	Х
💶 Ethiopia: ልታዩት የሚገባ ስø 🕑 🗙	M Inbox (4) - keleni1986@gmail.c 🗙	🌢 Home	× 🞯 EthioInfo	:	× +				
\leftrightarrow \rightarrow C $rac{1}{2}$	i www.dataforalldemo.org/das	hboard/v1/ethioinfo/ethioinfo#/				⊵ ☆	lii\	€	≡
٢	EthioInfo Dashbo	bard							^
SDG	DEMOGRAPHY & ECONOMY	EDUCATION NUTRITION	HEALTH	PROTECTION	ENVIRONMENT				
Area: l	Ethiopia v								
		Рори	94,352,000 Population size Number			41,285,822 Population size, <18 yr _{Number}			
		Source: ETH_	CSA Population projec	ction_2017	Source: ETH_CSA	Population projection_2017			
	3 Population annual growth rate	Population si 30000000 20,917 20000000	ze <18 yr, Number ,616 20,364		* 5	*			*
Type here to search		e 📄 🕄 🔯	9			ጽ ^ Έ] ⊈≫) <i>с¶</i> 3 9:12 A 1/18/2		2

Health Indicator

<u>File E</u> dit <u>V</u> iew Hi <u>s</u> tory <u>B</u> ook	kmarks <u>T</u> ools <u>I</u>	<u>H</u> elp							<u>**</u>	- ć	2	Х
🔁 Ethiopia: ልታዩት የሚገባ ስም 🤅	$\odot \times \mid \mathbf{M}$ Inl	oox (4) - keleni1986@gmail.a 🗙 🛛	🕹 Home	×	😡 EthioInfo		× +					
← → ♂ ⓓ	0) www.dataforalldemo.org/da	shboard/v1/ethioin	fo/ethioinfo#/			. 24%	⊠ ☆		III\		≡
-	🔹 Et	hioInfo Dashb	oard									^
	SDG DE	MOGRAPHY & ECONOMY	EDUCATION	NUTRITION	HEALTH	PROTECTION	ENVIRONMENT					
,	Area: Ethiop	ia v										
	1	450	Total	Children age	12-23 mon	ths fully immu	nized, Percent					
	(54	Polio 0	81	Polio 1	39 Polio 2	53 Polio 3				
			27	BCG	69	DPT 1	56 DPT 2	65 DPT 3				
	V	2	Source:	CSA_DHS_2016								
		Antenatal care p	rovider	=		Percentage	delivered by a skilled	provider	Ξ			
	40	28.4	35.5		30			27.7				~
Type here to se	earch	₽ (□)	2 📄 🧕) 🔯 🔮				x ⁴ ~	、 臣 む 🖑	9:13 AN 1/18/20		2

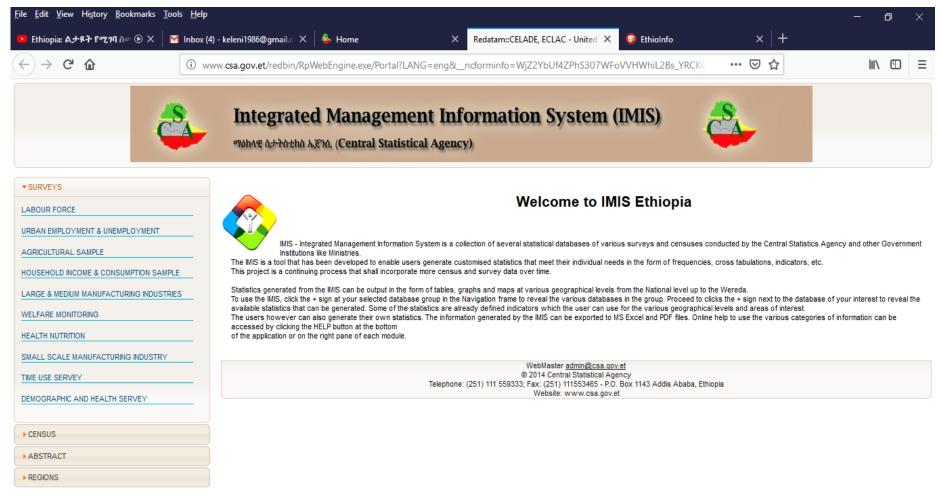
Integrated Management Information System(IMIS)

- IMIS Integrated Management Information System is a collection of several statistical databases of various surveys and censuses
- The IMIS is a tool that has been developed to enable users generate customized statistics that meet their individual needs in the form of frequencies, cross tabulations, indicators, etc.

Integrated Management Information System(IMIS) Cont'd

- Indicator based Statistical Abstract also incorporated in IMIS.
 - Agriculture
 - Mining
 - Manufacturing
 - Trade
 - Education
 - Health and so on.....
- Four Regional state basic indicator data are also populated in the system from the following bureau .
 - BOFED
 - BOWCY
 - BOA
 - Health
 - Education

Integrated Management Information System(IMIS) interface



PB

S

0

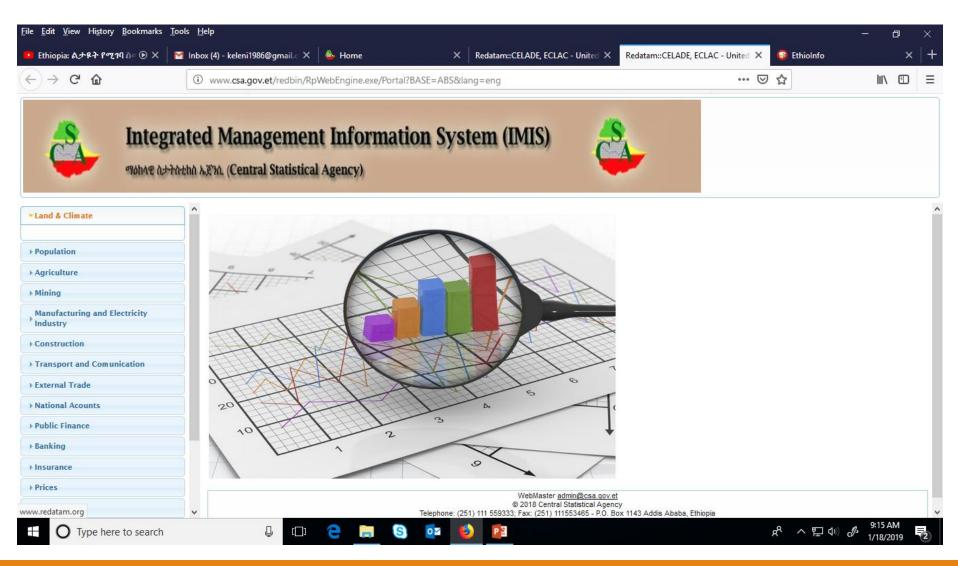
ヘ 🗉 🕼 🥼

www.csa.gov.et



Type here to search

Statistical Abstract interface



Population Size by Sex (Sample taken from Abstract)

<u>File Edit View History Bookmarks T</u> ools I	<u>H</u> elp			—	đ	×
💶 Ethiopia: ልታዩት የሚገባ ስወ 🕑 🗙 🛛 Int	oox (4) - keleni1986@gmail. 🗙 🛛 📥 Home	X Redatam::CELADE, ECLAC - United X	Redatam::CELADE, ECLAC - United 🗙	🜍 Ethiolnfo	×	+
$(\leftarrow) \rightarrow$ C' (a)	www.csa.gov.et/redbin/RpWebEngine.exe/Portal?BASE=Al	3S⟨=eng	⊌	☆ I	II\ 🗉	≡
	ed Management Information S ৯.ই%. (Central Statistical Agency)	ystem (IMIS)				
► Land & Climate	Population By Age Group					
✓ Population						
Population By Age Group	Select Regions, Period, Indicators and Filters	_				
Population By Urban/Rural	Table Title					
Population By Zone						
→ Agriculture	Regions ~ Periods ~ Indicator ~ Sel. all Sel. all Sel. all					
→ Mining	Ethiopia A 2008 A 0-4 MALE A					
Manufacturing and Electricity	Tigray 2009 0-4 FEMALE Afar 2010 5-9 FEMALE Amhara 2011 5-9 FEMALE					
Construction	Oromia 2012 10-14 MALE Somali 2013 10-14 FEMALE Benishan Gumz 2014 15-19 MALE					
> Transport and Comunication	SNNP 2015 15-19 FEMALE Gambella 2016 20-24 MALE					
→ External Trade	Hareri ¥ 2017 ¥ 20-24 FEMALE ¥					
National Acounts	Output style Sumary Table ~					
→ Public Finance						
Banking	Select the Table Format					
Type here to search	l 🗇 🦻 📄 😒 💁	()			16 AM 8/2019	2
				1/1	0/2015	Ŀ

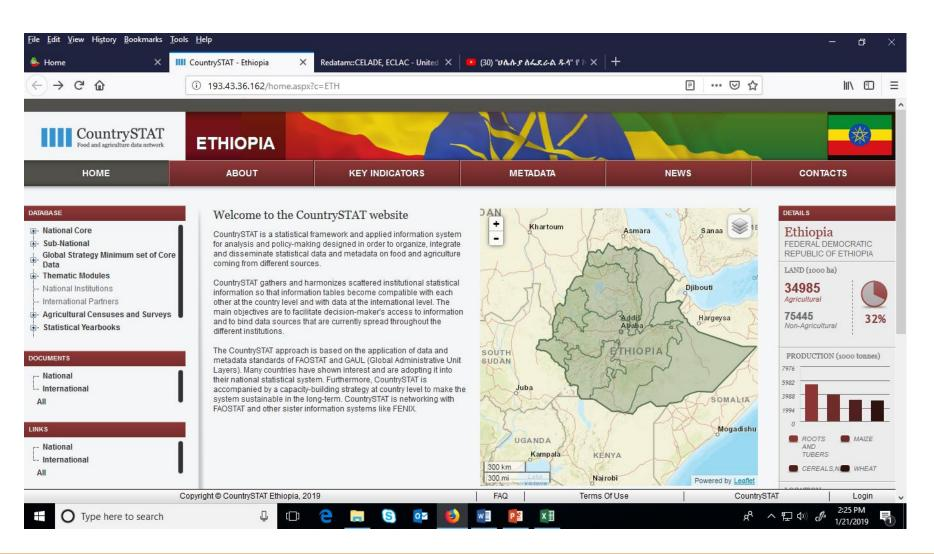
Population Size by Sex (Sample taken from Abstract)

<u>F</u> ile <u>E</u> dit <u>V</u> iew Hi <u>s</u> tory <u>B</u> ookmarks]	[ools <u>H</u> elp		– o ×	<
🕒 Ethiopia: ልታዩት የሚገባ ስ¤ 🕑 🗙	🍯 Inbox (4) - keleni 1986@gmail. 🗢 X 🛛 🌲 Home 🛛 🗙 🛛 Redatam:: CEL	ADE, ECLAC - United × Redatam::CELADE, ECLAC - United ×	Ethiolnfo $ imes $ -	+
$\overleftarrow{\bullet}$ > C $\textcircled{\bullet}$	(i) www.csa.gov.et/redbin/RpWebEngine.exe/Portal?BASE=ABS⟨=eng	··· 🗟 🌣	, III\ 🗊 E	=
	rated Management Information System (IM কেন্দ্রীন (Central Statistical Agency)	IS)		
▶ Land & Climate	Population By Age Group			^
- Population				
Population By Age Group	Table			
Population By Urban/Rural				
Population By Zone	ECLAC/CELADE Redatam+SP 01/18/2019			
Agriculture	Crosstab			
→ Mining	of Indicator by Regions			
Manufacturing and Electricity	by Periods Indicator Regions	Periods		
► Construction	Indicator Regions	2018		
Transport and Comunication	Ethiopia Ethiopia	5 632 458 2018		
External Trade	Ethiopia	5 451 905		
National Acounts	5-9 MALE Ethiopia	2018 5 678 976		
Public Finance	5-9 FEMALE Ethiopia	2018 5 489 631		
	10-14 MALE	2018		
▶ Banking	Ethiopia	5 444 509 2018		
Type here to search	u e <u>s</u> s <u>s</u>	٩	へ EP (小) (タ・17 AM 1/18/2019 💀	Ì

CountrySTAT

- Is an integrated system for national food and agricultural statistics.
- Used worldwide by approximately 50 Governments
- Promote international standards
- Facilitate exchange of data and metadata
- Improve access to statistics

CountrySTAT interface



www.csa.gov.et

Thank you