



## **Economic and Social Council**


Distr. LIMITED E/CONF. 92/BP.4a 11 April 2000 ORIGINAL: ENGLISH


FIFTEENTH UNITED NATIONS REGIONAL CARTOGRAPHIC CONFERENCE FOR ASIA AND THE PACIFIC Kuala Lumpur, 11- 14 April 2000 Item 9 (d) of the provisional agenda\*

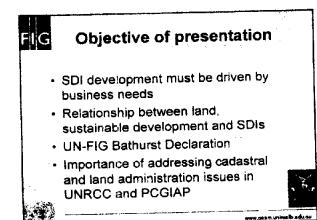
#### REPORTS ON ACHIEVEMENTS IN SURVEYING, MAPPING AND CHARTING IN ADDRESSINGNATIONAL, SUBREGIONAL, REGIONAL AND GLOBAL ISSUES, INCLUDING: LAND REFORM, LAND MANAGEMENT, PLANNING AND DEVELOPMENT

Powerpoint Presentation

( By Ian Williamson)










#### Land Administration

- Land Administration: process of determining, recording and disseminating information about the tenure, value and use of land when implementing land management policies
- Most countries in region have major land administration projects underway

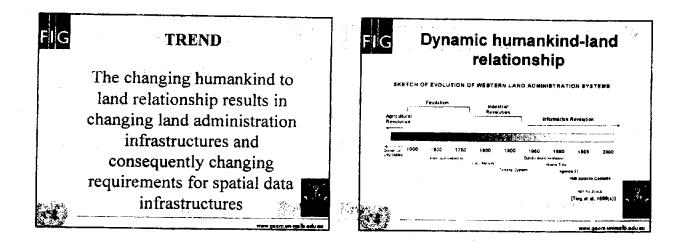





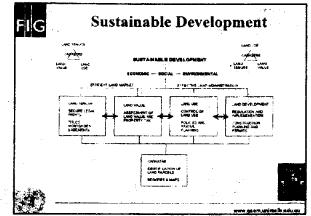
### Sustainable Development

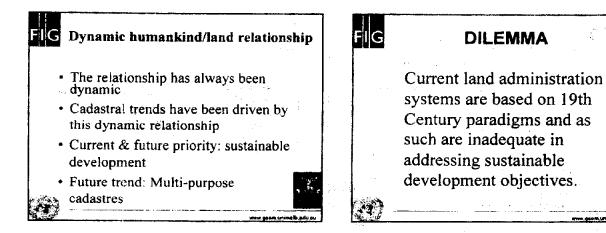
WHAT BE DIT . STITLE

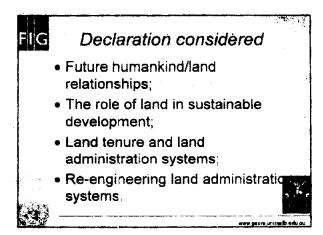
Development that effectively incorporates economic, social, and environmental factors within a framework of institutional, political, legal and technological systems conducive to appropriate decisionmaking.




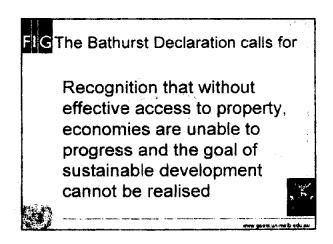


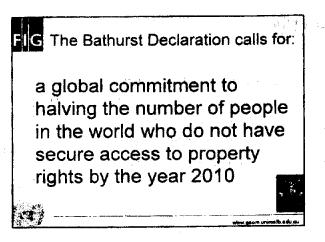


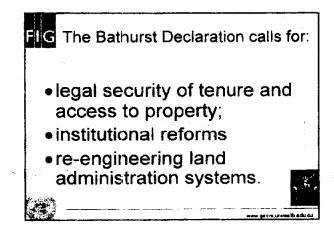












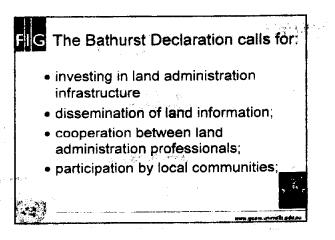
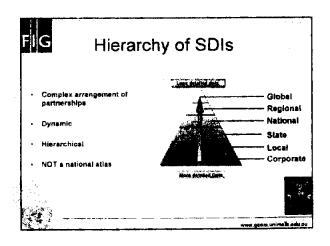
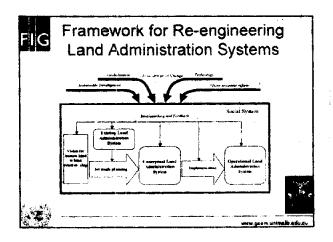
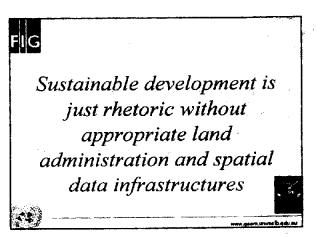
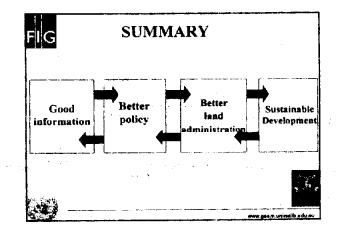


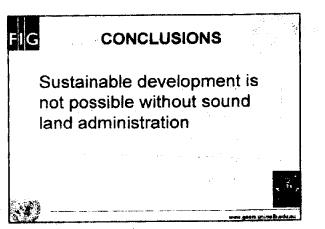
FIG	Developing spatial information management strategies
L. L.	Changing humankind-land relationship
	una secon una secon una







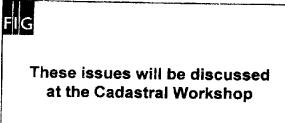




# FIG CONCLUSION UNRCC and PCGIAP must give priority to cadastral and land administration issues if member Nations are to develop the next generation of spatial data infrastructures

Č., (





Thursday 2.00-5.30pm

vana geore unimello e