

US NSDI: The Business Case and Operational Framework

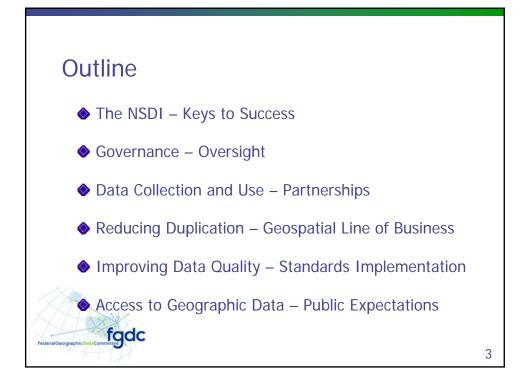
Ninth United Nations Regional Cartographic Conference for the Americas New York, August 12, 2009

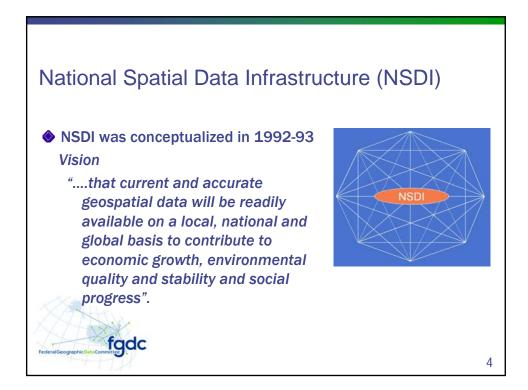
Ivan B. DeLoatch, Executive Director

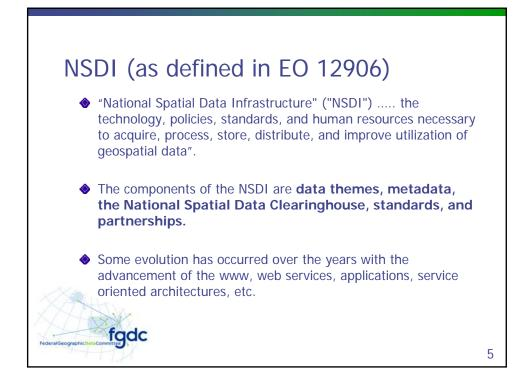
Title of Paper

"How the NSDI reaches significant savings for data collection and use, reduces duplication of efforts among agencies, improves data quality and makes geographic data more accessible to the public".

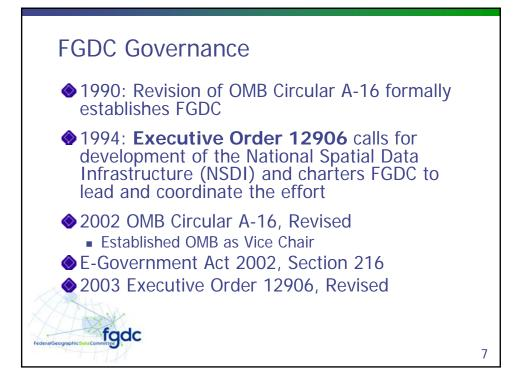




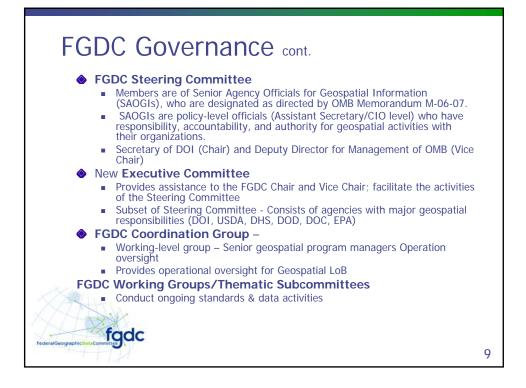


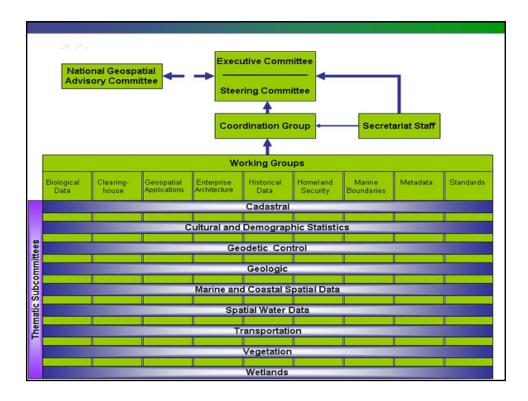













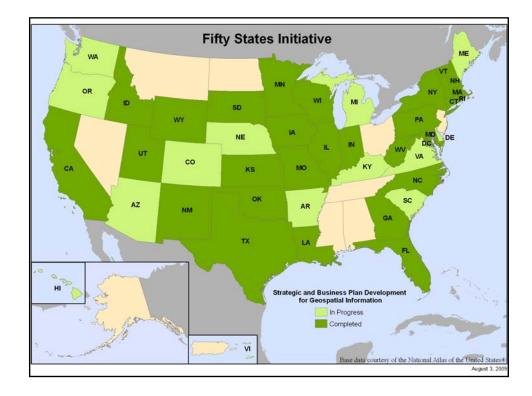


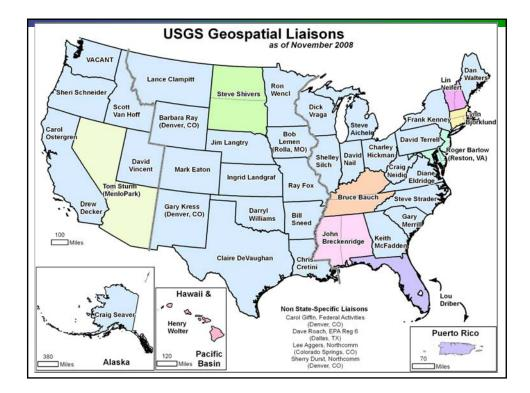












	TNM FY08 Data Partnerships				
	NGP Partnership and Mapping Contracts Funding	Partner Funding	Total Project Cost	Leveraging Ratio	
Imagery	\$1,596,902	\$30,440,552	\$32,037,454	20.1	
Elevation	\$2,239,364	\$21,326,959	\$23,566,322	10.3	
Hydrography	\$423,766	\$1,033,766	\$1,457,532	3.4	
Names	\$253,749	\$253,749	\$378,749	1.5	
Transportation	\$512,758	\$6,559,542	\$7,072,300	13.8	
Structures	\$329,528	\$319,295	\$648,823	2.0	
Boundaries	\$20,000	\$20,000	\$40,000	2.0	
NSDI	\$311,845	\$414,359	\$726,204	2.3	
TOTAL	\$5,687,912	\$60,368,222	\$65,927,384	11.6	



