United Nations E/CONF.101/127



Economic and Social Council

Distr.: General 3 June 2012 Original: English

Tenth United Nations Conference on the Standardization of Geographical Names

New York, 31 July – 9 August 2012 Item 11(c) of the provisional agenda* **Toponymic data files and gazetteers: Data maintenance**

The progress work of toponymic geo-database for preparing National Gazetteer

Submitted by Indonesia**

^{*} E/CONF.101/1.

^{**} Prepared by the Secretariat of National Team for the Standardization of Geographical Names

Summary

Indonesian toponymic geo-database is facing a new paradigm with the born of Act Number 4 Year 2011 regarding Geospatial Information and the transformation of National Coordination Agency for Surveys and Mapping (BAKOSURTANAL) into *Badan Informasi Geospasial* (BIG). Toponymic geo-database conducted by BAKOSURTANAL in the last stage, where collected into region and developed as seamless toponymic geo-database in order to establishing National Gazetteer. In this paper describe the current status of toponymic geo-database.

Background

Indonesian toponymic geo-database is facing a new paradigm with the born of Act Number 4 Year 2011 regarding Geospatial Information and the transformation of National Coordination Agency for Surveys and Mapping (BAKOSURTANAL) into *Badan Informasi Geospasial* (BIG). In this Act Number 4 Year 2011 Article 12 letter d mentioned geographical names as part basic geospatial information and proceed with Article 15 which states that the name referred topographical collected using procedures for the collection of topographical names in accordance with the provisions of the legislation. This is in line with Presidential Regulation No. 112/2006 concerning the National Team for Standardization of Geographical Names in Indonesia and the Minister of Home Affairs Regulation No. 39/2008 on General Guidelines for Standardization of Topographic Names. Two aims of standardization of topographical names closely related with Act No.4/2011 are providing an accurate geospatial data and information on topographical names of the Unitary Republic of Indonesia and publishing national gazetteers to provide a common understanding on topographical names in Indonesia.

Providing data (status until 2011)

The availability of topographic map series of Indonesia at various scales such as 1:25,000-1:50,000 which compiled on seamless of toponymic geo-database (see Figure 1). But, topographic map series of Indonesia at scale 1:10,000 not yet compiled into seamless of toponymic database. Bopunjur area (Bogor, Puncak, and Cianjur), Mataram, and west coast of Sumatra Island already mapped in scale 1:10,000 (Figure 2). Those areas are already prepared in database, but not yet compiled into seamless of toponymic geo-database

The Development on Stage of Work

Start in 2011, software used in processing geographical names obtained from topographic map: AutoCAD Map, ArcGIS and MS Access. Previously, automated data-processing systems using ArcInfo but now used two GIS software: AutoCAD Map (data preparation) and ArcGIS (building toponymic geo-database and geographical names seamless form). In the future work, this toponymic geo-database will be loaded into The Indonesian Geographic Names Service (IGNS).



Figure 1. Availability Index of Topographic Base Map Scale 1:50,000 and 1:25,000 until year 2011 (Source: Centre for Topographic Base Mapping-BAKOSURTANAL, 2012)

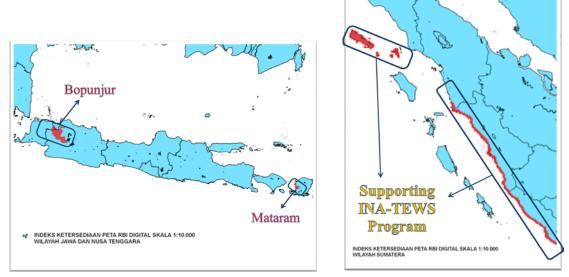


Figure 2. Availability Index of Topographic Base Map Scale 1:10,000 until year 2011 (Source: Centre for Topographic Base Mapping-BAKOSURTANAL, 2012)

The current status of toponymic geo-database

Toponymic geo-database conducted by BAKOSURTANAL in the last stage, where collected into region and developed as seamless toponymic geo-database in order to establishing National Gazetteer. The automated data-processing system of toponymic data has been presented in the Ninth United Nation Conference on the Standardization of Geographical Names (UNCSGN). In this paper describe the current status of toponymic geo-database. This geodatabase has been used on verification and validation the names of prefectures (administrative areas) in years 2009-2011. In 2012, toponymic geo-database prepared for verifying and validating the names of natural geographic feature in 8 (eight) Provinces in Indonesia.

Geographical names in toponymic geo-database obtained from topographic map series of Indonesia at various scales such as 1:25,000-1:50,000. The progress work of 2004-2011 on activities of building database of geographical names almost compiled all geographical names from the maps. In order to maintenance toponymic geo-database at the end of year always compiled into toponymic geo-database (Figure 3). In 2012, the activity of building database of geographical names conducted to complete Papua region. Those data stored into shapefile format and Ms. Access format (*.mdb), also on ORACLE centrally.

In the future work, toponymic geo-database will be processed into IGNS schema. The Indonesian Geographic Names Service is envisioned to be an authoritative source of geographic names in Indonesia. ESRI Global through ESRI Indonesia provides support for BAKOSURTANAL toward the development of an initial operating capability of IGNS. IGNS will be managed at BAKOSURTANAL as part of the Indonesian Spatial Data Infrastructure (Ina-SDI). ESRI Global proposes an initial schema for IGNS reference data as listed below.

- OBJECTID: <auto generated>
- NAMA_GEOGRAFIS: [NAMA_GEO2]
- JENIS: [NAMA_UNSUR]
- STATUS: "Telah diverifikasi"
- SUMBER: "BIG, Toponim 2012"
- KETERANGAN: [NAMA_GEO2] & " " & " koordinat: " & [KOORDINAT] & ", unsur: " & [UNSUR] & ", index peta: " & [NAMA_PETA] & "-" & [NOMOR_PETA] & "-" & [GRID_PETA] & ", skala cetak 1:" & [SKALA_PETA] & ", terletak di desa " & [DESA] & ", kecamatan " & [KECAMATAN] & ", kabupaten " & [KABUPATEN] & ", provinsi " & [PROVINSI]
- LINTANG: [LINTANG]
- BUJUR: [BUJUR]
- KIRIBAWAH_X: [BUJUR] 0.3
- KIRIBAWAH_Y: [LINTANG] 0.3
- KANANATAS_X: [BUJUR] + 0.3
- KANANATAS_Y: [LINTANG] + 0.3
- PRIORITAS: 1



Figure 3. The status of Toponymic Geo-database until 2011

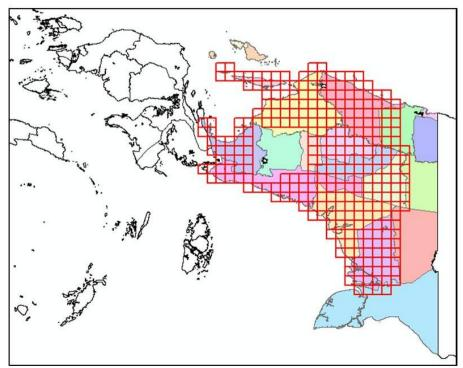


Figure 4. Index of Work on Building Toponymic Geo-database in year 2012

The result of toponymic geo-database, in printing needs to help user, this database prepared on its printing format in gazetteer for each scale. In this compiled database there are two map scale; 1:50,000 and 1:25,000 which can be seen in the map sheet number (on printing format).

NAMA GEOGRAFIS	NAMA UNSUR	KOORDINAT PUSAT/MUARA	KOORDINAT HULU	ELEVASI DESA		KECAMATAN	NO. PETA
Abianbase	Kampung	115 10 53 T 08 42 46 S		62	Kuta (Kel)	Kuta	1707-332
Abianbase, Kelurahan	Kelurahan	115 10 16 T 08 35 30 S		139	Abianbase (Kel)	Mengwi	1707-334
Abiansemal, Desa	Desa	115 12 58 T 08 32 00 S		177	Abiansemal	Abiansemal	1707-334
Abiansemal, Kecamatan	Kecamatan	115 13 09 T 08 31 15 S		186	Abiansemal	Abiansemal	1707-334
Adeng, Pangkung	Sungai	115 12 59 T 08 29 50 5	115 12 41 T 08 28 12 5	187	Punggul	Abiansemal	1707-612
Adeng, Tukad	Sungai	115 07 29 T 08 36 33 S	115 07 58 T 08 35 46 5	28	Munggu	Mengwi	1707-333
Agantaka, Desa	Desa	115 14 35 T 08 34 52 S		156	Agantaka	Abiansemal	1707-334
Alaslelagi, Jelinjing	Sungai	115 06 18 T 08 38 38 5	115 06 23 T 08 38 12 5	- 0	Munggu	Mengwi	1707-331
Ambengan	Kampung	115 11 48 T 08 29 34 S		156	Ayunan	Abiansemal	1707-612
Ambengan	Kampung	115 13 12 T 08 24 47 S		451	Persiapan Pangsan	Petang	1707-612
Anakan, Pangkung	Sungai	115 13 29 T 08 21 16 5	115 13 30 T 08 19 49 5	596	Persiapan Sulangai	Petang	1707-614
Anakayung, Tukad	Sungai	115 13 57 T 08 25 38 5	115 15 07 T 08 21 17 5	429	Carangsari	Petang	1707-612
Anggungan	Kampung	115 13 49 T 08 27 14 S		346	Carangsari	Petang	1707-612
Anggungan Dauh	Kampung	115 13 39 T 08 27 13 S		353	Carangsari	Petang	1707-612
Anyar	Kampung	115 11 26 T 08 28 36 S		254	Sembung	Mengwi	1707-612
Anyar	Kampung	115 13 16 T 08 26 50 S		372	Carangsari	Petang	1707-612
Anyar	Kampung	115 11 18 T 08 29 37 S		168	Sobangan	Mengwi	1707-612
Anyar	Kampung	115 10 19 T 08 43 49 S		49	Kuta (Kel)	Kuta	1707-332
Anyar	Kampung	115 13 09 T 08 45 40 S		31	Tanjungbenea (Kel)	Kuta	1707-314
Anyar Kaja	Kampung	115 09 44 T 08 38 41 S		101	Kerobokan (Kel)	Kuta	1707-332
Anyar Kelod	Kampung	115 09 34 T 08 38 57 S		100	Kerobokan (Kel)	Kuta	1707-332
Kabupaten Badung, Provinsi Ba Pusat Pemetaan Dasar Rupabu Edisi 1 @ 2012, BAKOSURTAN	ımi (PDR) - BAKOSURTANAL					Н	lalaman 1 dari 3

Figure 5. Gazetteer of Badung Regency (Map Scale 1:25,000)

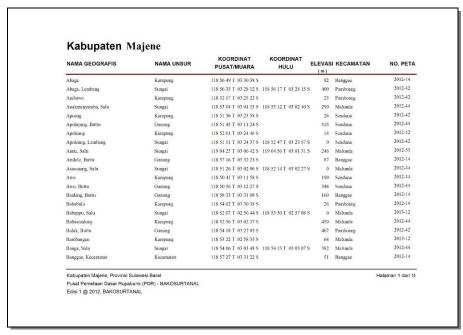


Figure 6. Gazetteer of Majene Regency (Map Scale 1:50,000)

