



Side Event: Demonstration of New Gazetteers/Databases

Date/Time: Tuesday 31 July 2012, 1pm to 2.45pm

Chair: Pier-Giorgio Zaccheddu, Convenor of the Working Group on

Toponymic Data Files and Gazetteers of UNGEGN

Wendy Shaw | Secretary, New Zealand Geographic Board Ngā Pou Taunaha o Aotearoa

See related Report E/CONF.101/51 on the UNGEGN Website

UNCSGN / UNGEGN, New York, 30 July to 10 August 2012

newzealand.govt.nz

#### **Outcomes for External Users**



- Access to history, origin and meaning for official names
- Text and spatial searching
- View physical extent of officially name named features
- Open layers of data for WFS connection or downloads

### **Project Work Allocation**

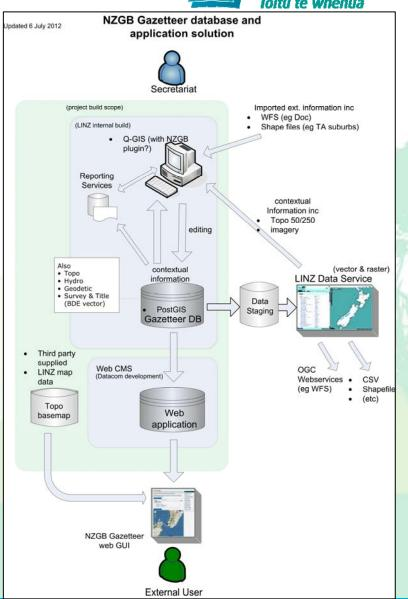


- RFP Request For Proposal, 2010 resulted in the need for a more cost-effective solution
- Database design/schema, build, testing, migration, open layers, base map, completed internally by LINZ
- Web Application developed by Datacom, LINZ's IT service provider
- Base map hosted/served by third party (Koordinates Ltd)

## **Application Solution**



- Secretariat
  - Quantum GIS
- External User
  - Web Application
  - LINZ Data Service



#### Postgresql/PostGIS/Quantum GIS

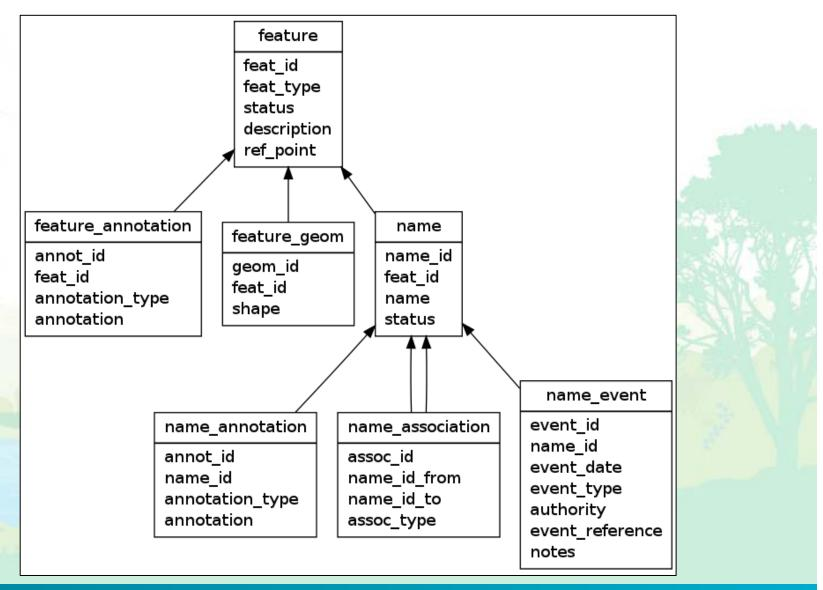


#### **Benefits:**

- Open source components
- Customised Quantum GIS Management application built with Python
- Easy incorporation of many mapping data services
- Uses in-house knowledge/expertise
- Low total cost
- Responsive open source community for support

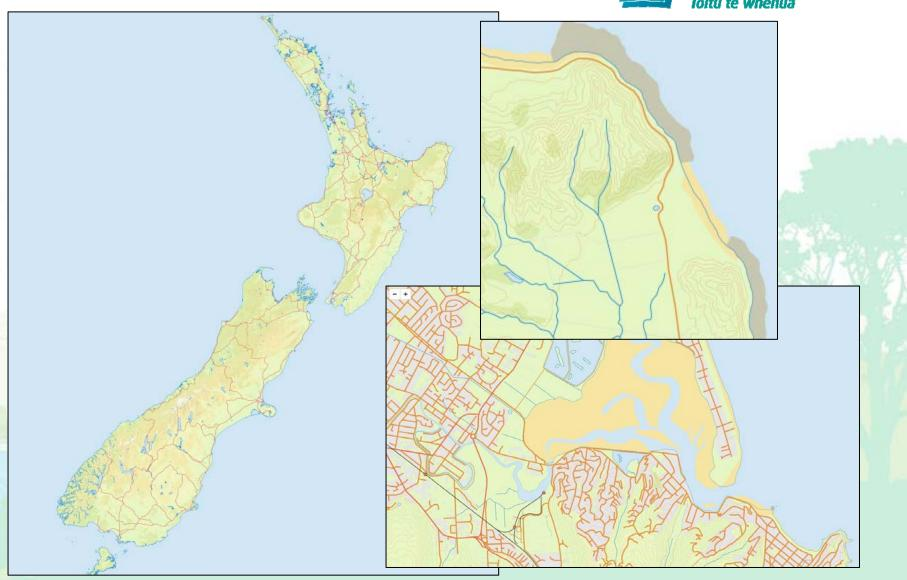
#### Database Model/Schema





# **Base Map**





## Constraints/Issues/Challenges



- Web App does not have a base map for Antarctica or the Continental Shelf of New Zealand
- Web App does not include advanced searches, eg searching for just official names. Rationale: cost and simplicity, noting that external users can download the whole dataset as a CSV file or use the open layers in their GIS applications
- Data quality issues from current data formats
- LINZ staff working on other priorities

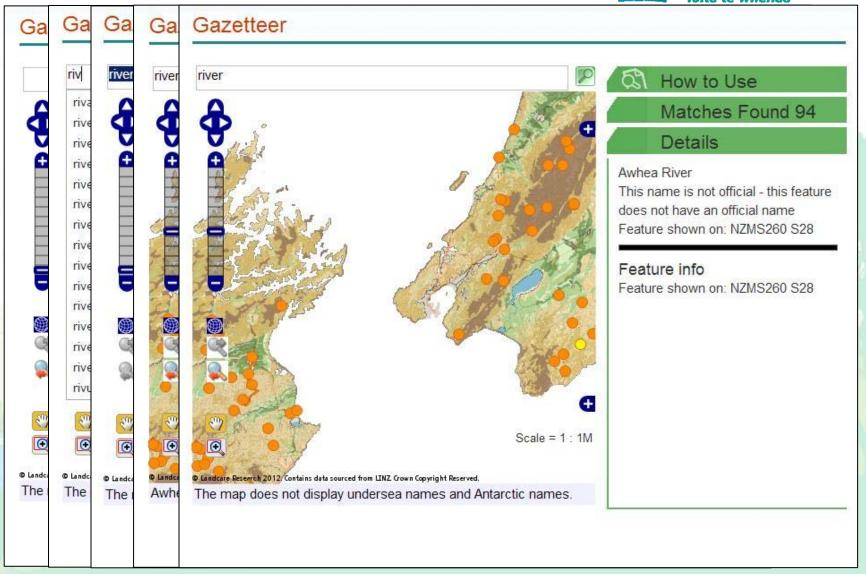
#### Before - XLS or PDF



|                           |             |               | 1                   |                | _          | _        |         |   |                              |             |   |  |
|---------------------------|-------------|---------------|---------------------|----------------|------------|----------|---------|---|------------------------------|-------------|---|--|
| Official <b>N</b> ame     | Name Status | Feature       | Statutory Reference | Land District  | Projection | Northing | Easting | Datum   | Latitude                     | Longitude   | Description   |  |
| Abbess Peak               | Approved    | Peak          | 1925 (HON) p.1      | Canterbury     | NZTM2000   | 5160700  | 1381500 | NZGD2000                                      | 43 40 28 S                   | 170 17 22 E | On the Liebig Range   |  |
| Abbey Pass                | Approved    | Pass          | 1972 (18) p.379     | Canterbury     | NZTM2000   | 5161000  | 1381200 | NZGD2000                                      | 43 40 18 S                   | 170 17 09 E | Mountain pass immediately west of                                     |  |
| Abbot Peak                | Approved    | Peak          | 1925 (HON) p.1      | Canterbury     | NZTM2000   | 5161600  | 1381700 | NZGD2000                                      | 43 39 60 S                   | 170 17 32 E | One the Liebig Range  |  |
| ABC Cave                  | Approved    | Cave          | 1995 (69) p.1847    | Otago          | NZTM2000   | 4936000  | 1401900 | NZGD2000                                      | 45 42 04 S                   | 170 27 19 E | Trampers cave W of The Gap on   |  |
| Abel Glacier              | Approved    | Glacier       | 1962 (73) p.2021    | Westland       | NZTM2000   | 5199900  | 1408400 | NZGD2000                                      | 43 19 46 S                   | 170 38 12 E | Leading from Garden of Eden Ice<br>half a mile above its confluence w |  |
| Abel Janszoon Glacier     | Approved    | Glacier       | 1982 (76) p.2163    | Westland       | NZTM2000   | 5173700  | 1370000 | NZGD2000                                      | 43 33 15 S                   | 170 09 09 E | Correct spelling of glacier on north                                  |  |
| Abel Lake                 | Approved    | Lake          | 1987 (62) p.1964    | Westland       | NZTM2000   | 5198800  | 1408500 | NZGD2000                                      | 43 20 21 S                   | 170 38 15 E | Lake on west side of Main Divide.                                     |  |
| Abel Tasman National Park | Approved    | National Park | 1943 (HON) p.1      | Nelson         | NZTM2000   | 5481100  | 1591700 | NZGD2000                                      | 40 49 16 S                   | 172 54 06 E | Between Totaranui and Marahau   |  |
| Abel Tasman Point         | Approved    | Point         | 1949 (22) p.858     | Nelson         | NZTM2000   | 5483400  | 1593300 | NZGD2000                                      | 40 48 01 S                   | 172 55 14 E | On the headland between Ligar B                                       |  |
| Abel Tasman Roadstead     | Approved    | Strait        | 1990 (191) p.4192   | Marlborough    | NZTM2000   | 5484992  | 1685429 | NZGD2000                                      | 40 46 54 S                   | 174 00 45 E | Off E coast of D'Urville Island. And<br>Tasman, 1642                  |  |
| Abruzzi Glacier           | Approved    | Glacier       | 1938 (HON) p.1      | Otago          | NZTM2000   | 5061800  | 1233700 | NZGD2000                                      | 44 30 15 S                   | 168 23 32 E | On Dart slopes of Johansen and N                                      |  |
| Abseil Peak               | Approved    | Peak          | 1999 (64) p.1492    | Otago          | NZTM2000   | 5116000  | 1333900 | NZGD2000                                      | 44 03 39 S                   | 169 40 40 E | Peak 2435, near Mt Huxley. Not n                                      |  |
| Acacia Bay North          | Approved    | Bay           | 1999 (64) p.1492    | South Auckland | NZTM2000   | 5711200  | 1863400 | NZGD2000                                      | 38 42 31 S                   | 176 01 45 E | Bay, Lake Taupo, between Waike<br>known as Acacia Bay                 |  |
| Acacia Bay South          | Approved    | Bay           | 1999 (64) p.1492    | South Auckland | NZTM2000   | 5710700  | 1863200 | NZGD2000                                      | 38 42 47 S                   | 176 01 37 E | Bay, Lake Taupo, between Waike<br>known as Acacia Bay                 |  |
| Access Peak               | Approved    | Peak          | 1956 (17) p.406     | Southland      | NZTM2000   | 5033700  | 1197400 | NZCD2000                                      | 44 44 42 6                   | 407 EA EE E | South of the confluence of the wes                                    |  |
| Acheron Flat              | Approved    | Flat          | 1970 (10) p.297     | Canterbury     | NZTM2000   | 5192200  | 1486700 | Officia                                       | ai Name                      |             |   |  |
| Acheron Lakes             | Approved    | Lake          | 1976 (110) p.2453   | Southland      | NZTM2000   | 4986900  | 1214500 | Abbots Creek Recreation Reserve               |                              |             |   |  |
| Achilles Peak             | Approved    | Peak          | 1943 (HON) p.1      | Canterbury     | NZTM2000   | 5173600  | 1416500 | ⊅ Abel Tasman National Park                   |                              |             |   |  |
| Achilles Point            | Approved    | Point         | 1940 (HON) p.1      | North Auckland | NZTM2000   | 5920800  | 1766200 | N   |                              |             |   |  |
| Aciphylla Creek           | Approved    | Stream        | 1979 (42) p.1553    | Westland       | NZTM2000   | 5206500  | 1413200 | 🖒 Abel Tasman Scenic Reserve                  |                              |             |   |  |
| Ada Flat                  | Approved    | Flat          | 1974 (11) p.233     | Canterbury     | NZTM2000   | 5313400  | 1566900 | Abut Head Scenic Reserve                      |                              |             |   |  |
| Adam Creek                | Approved    | Stream        | 1975 (62) p.1632    | Westland       | NZTM2000   | 5094000  | 1218300 | <u>                                      </u> |                              |             |   |  |
| Adam Creek                | Approved    | Stream        | 1964 (79) p.2365    | Westland       | NZTM2000   | 5152000  | 1294400 |   | Ackers Point Scenic Reserve  |             |   |  |
| Adams Bum                 | Approved    | Stream        | 1953 (67) p.1920    | Southland      | NZTM2000   | 4972900  | 1156900 | I Acton Stream Recreation Reserve             |                              |             |   |  |
| Adams Col                 | Approved    | Col           | 1963 (76) p.1921    | Westland       | NZTM2000   | 5200900  | 1412500 | Adama Müldarnasa Araa                         |                              |             |   |  |
| Adams Flat                | Approved    | Flat          | 1971 (13) p.259     | Westland       | NZTM2000   | 5205500  | 1412400 | Adams Wilderness Area                         |                              |             |   |  |
| Adams Glacier             | Approved    | Glacier       | 1962 (73) p.2021    | Westland       | NZTM2000   | 5202600  | 1412300 | Adderley Head Scenic Reserve                  |                              |             |   |  |
| Adams Hill                | Approved    | Hill          | 1966 (1) p.18       | Southland      | NZTM2000   | 4780300  | 1198600 |   |                              |             |   |  |
| Adams Stream              | Approved    | Stream        | 1982 (76) p.2163    | Canterbury     | NZTM2000   | 5213900  | 1500500 | 🖈 A'Deanes Bush Scenic Reserve                |                              |             |   |  |
| Adderley Head             | Approved    | Headland      | 2003 (73) p.1896    | Canterbury     | NZTM2000   | 5172000  | 1585800 | Ahaura River East Amenity Area                |                              |             |   |  |
| Adelaide Peak             | Approved    | Peak          | 1954 (80) p.2088    | Otago          | NZTM2000   | 5033300  | 1208800 | Ahaura Road Amenity Area                      |                              |             |   |  |
|                           |             |               |                     |                |            |          | Ahaura  | Ahaura Terraces Ecological Area               |                              |             |   |  |
|                           |             |               |                     |                |            |          |         | Abouro  | Ahaura-Kopara Scenic Reserve |             |   |  |

## After - Web Application





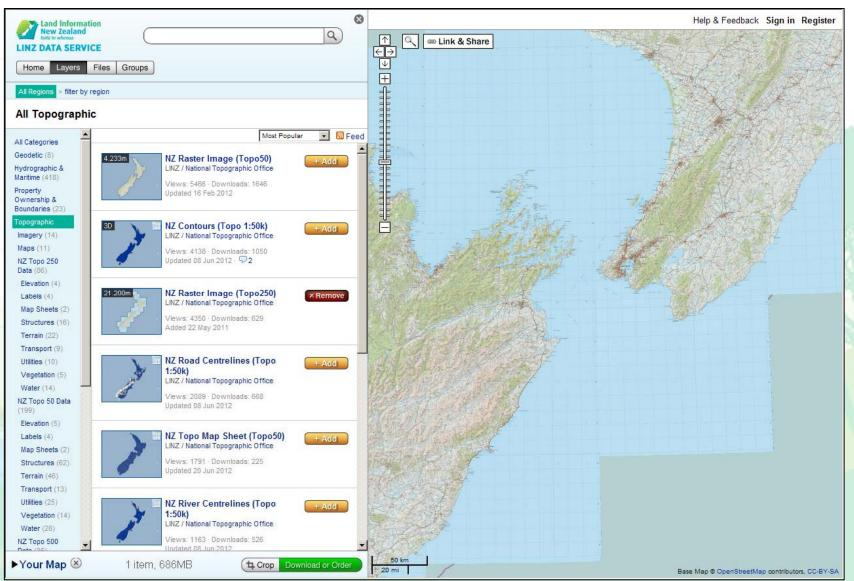
### **Demo of Web Application**



- http://dev.linz.govt.nz/about-linz/news-publicationsand-consultations/corporate-publications/gazetteer/
- Note that this is still in development and is not the final product/service
- Soft launch scheduled for mid-September 2012
- Brief pilot for external users, so an opportunity for UNGEGN members to participate?
- Ongoing improvements over time
- LINZ to investigate a Gazetteer Service to combine each of its 'Names' datasets (Electoral, Topographic, NZGB)

## **Open Layers**





#### **Contact**



Wendy Shaw, Secretary, NZGB, wshaw@linz.govt.nz, PO Box 5501, Wellington 6145, New Zealand 64 + 4 + 4600581, <a href="http://www.linz.govt.nz/placenames">http://www.linz.govt.nz/placenames</a>

