

**Australian Government** 

**Geoscience** Australia

## Disaster Risk Reduction and Climate Change Adaptation in the Australia-Pacific Region

Greg Scott President, PCGIAP Group Leader, National Mapping & Information Geoscience Australia

United Nations Regional Cartographic Conference for Asia-Pacific Bangkok Thailand, 26-29 October 2009 GEOSCIENCE AUSTRALIA

### Presentation context...

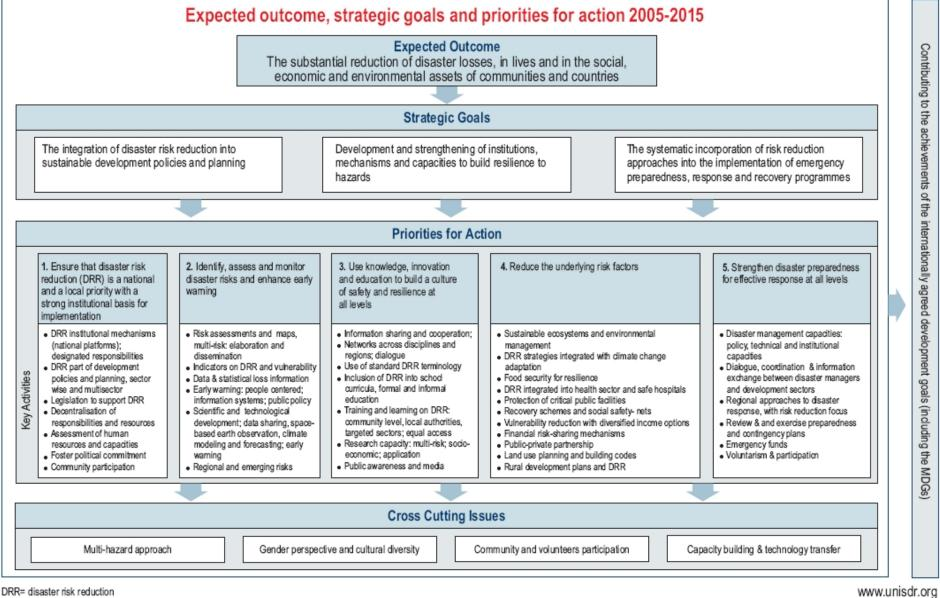
## **Disaster Risk Reduction**

## UN World Conference on Disaster Reduction

Convened in Jan 2005 in Japan, 168 countries adopted the Hyogo Framework for Action 2005-2015 as a blueprint for global disaster reduction



#### SUMMARY of the Hyogo Framework for Action 2005-2015: Building the Resilience of Nations and Communities to Disasters (Hyogo Framework)



## UN World Conference on Disaster Reduction

Convened in Jan 2005 in Japan, 168 countries adopted the Hyogo Framework for Action 2005-2015 as a blueprint for global disaster reduction

UNISDR defined disaster risk reduction as: "the reduction of disaster risks and adverse impacts of natural hazards, through systematic efforts to analyse and manage the causal factors of disasters, including through reduced exposure to hazards, lessened vulnerability of people and property, wise management of land and the environment, and improved preparedness for adverse events"

### Presentation context...

## **Climate Change Adaptation**



## UN World Conference on Disaster Reduction

- The Hyogo Framework calls on countries to reduce underlying risks by integrating risk reduction measures and climate change adaptation
- This will enable current and future efforts for climate change adaptation to benefit from practical experience in disaster risk reduction (DRR)
- Climate change and DRR are closely linked. More extreme weather events in the future are likely to increase the number and scale of disasters
- The existing methods and tools of DRR provide powerful capacities for adaptation to climate change
- Climate change is but another layer of complexity in DRR

### Presentation context...

## The Asia-Pacific Region

#### Asia-Pacific context...

#### Why does the Asia-Pacific region increasingly experience some of the world's worst natural disasters?

## 1. The region is subjected to many natural hazards

#### Volcanoes



200 million people in developing countries in the Asia-Pacific live within 50 km of a volcano

## Earthquakes



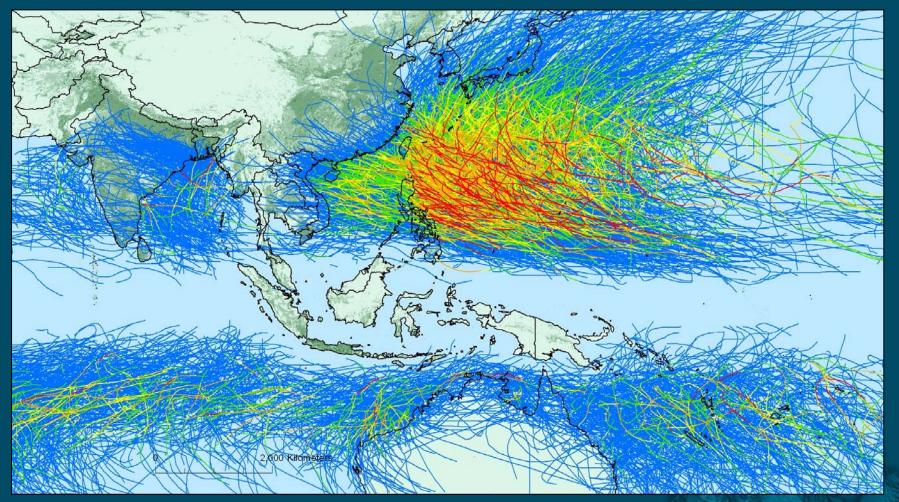
Earthquake events between 1900 and 2002 from USGS

## Tsunamis



Tsunami events from NOAA Tsunami Database

## Cyclones



Cyclone tracks 1945-2006, source Unisys and Joint Typhoon Warning Centre

#### Plus....

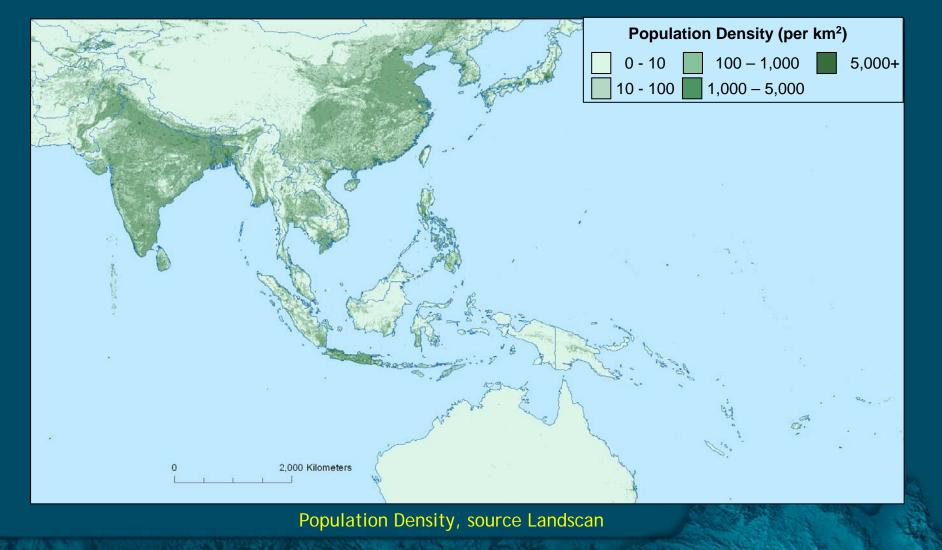


#### Asia-Pacific context...

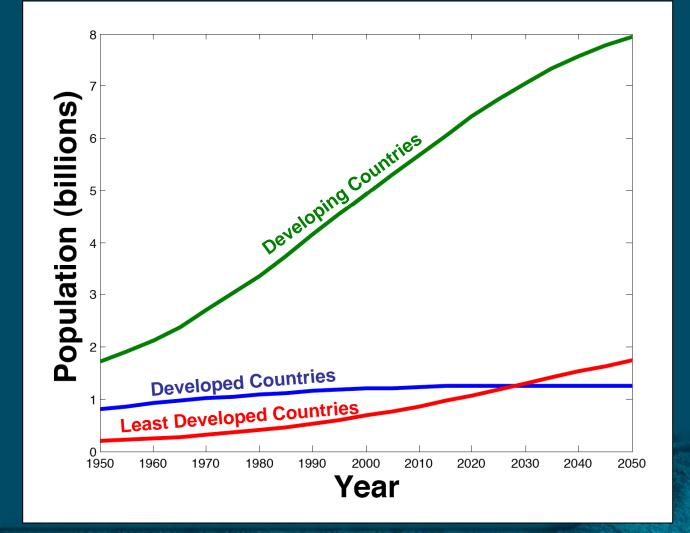
#### Why does the Asia-Pacific region increasingly experience some of the world's worst natural disasters?

# 2. The impact of population growth and urbanisation

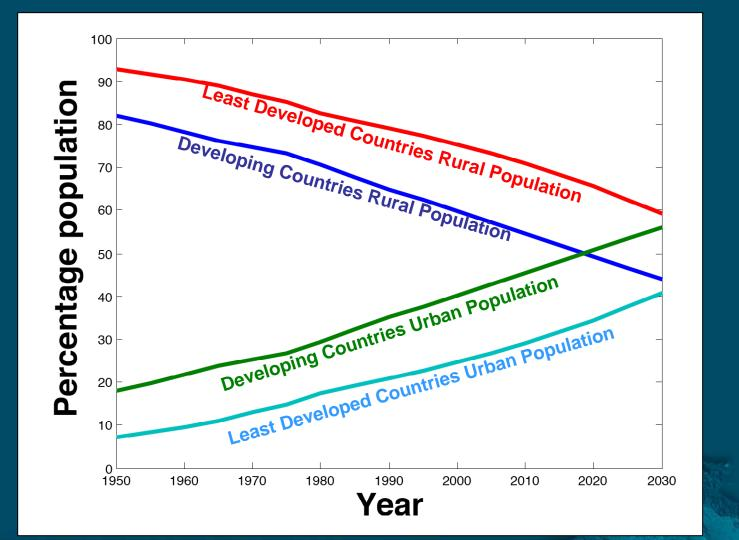
## **Population**



## 20<sup>th</sup> century population explosion



#### **Increasing urbanisation**



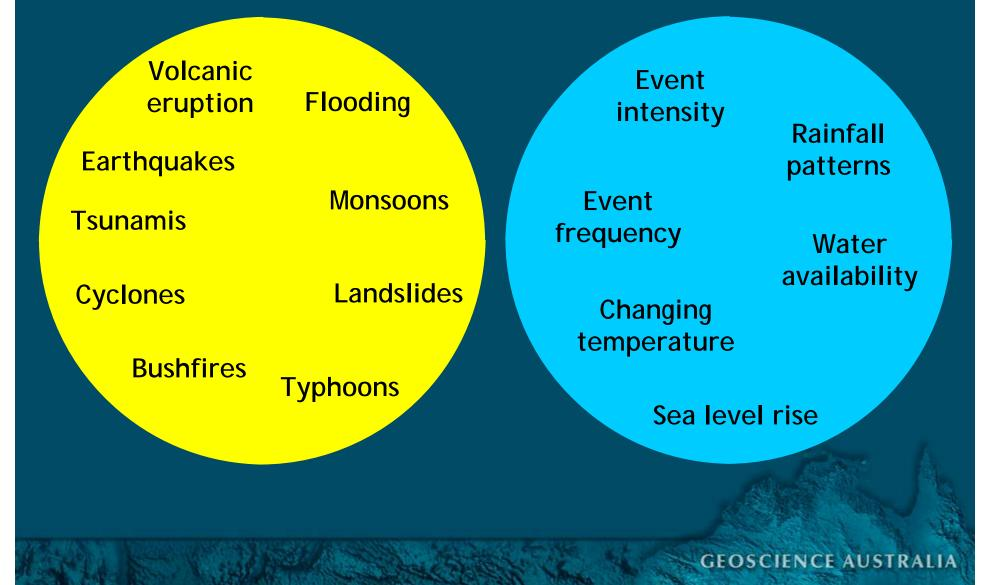
#### Asia-Pacific context...

#### Why does the Asia-Pacific region <u>increasingly</u> experience some of the world's worst natural disasters?

3. The impact of climate change?

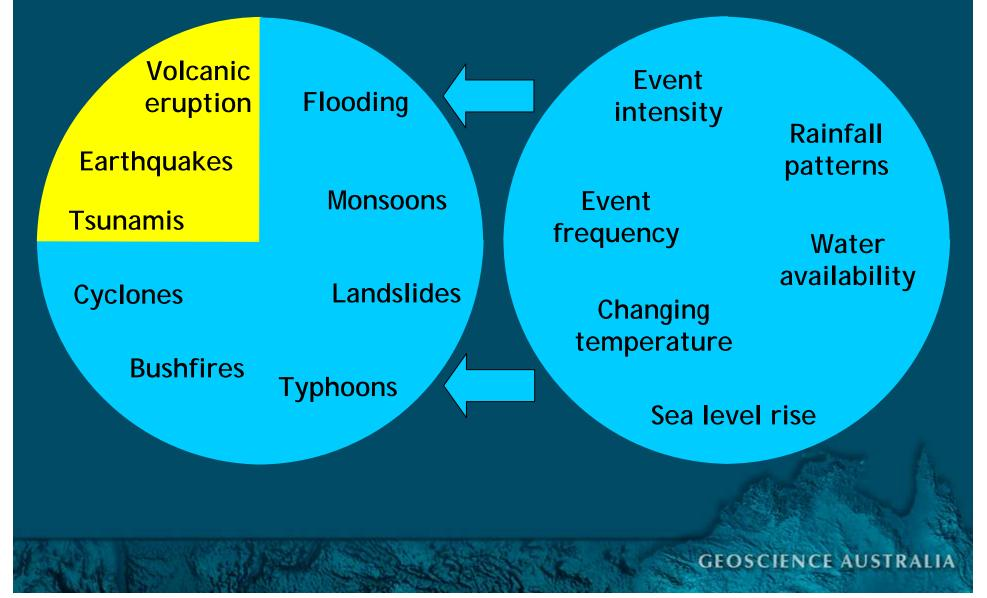
#### Natural hazards

#### **Climate change**



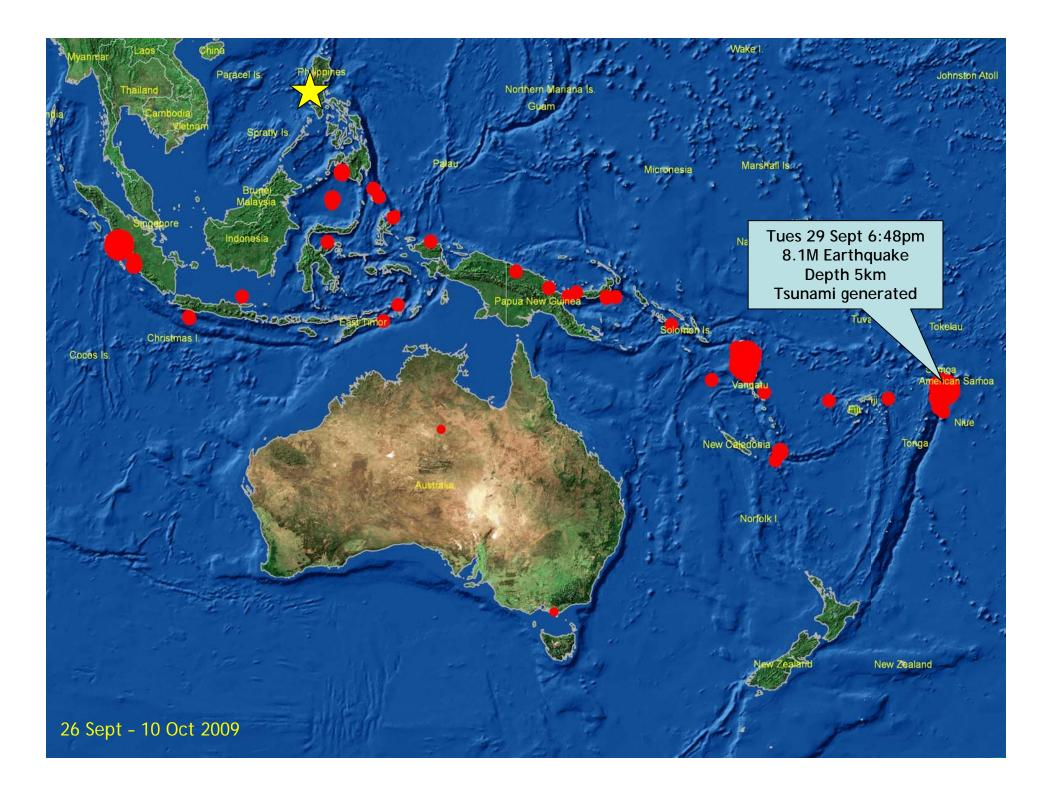
#### Natural hazards

#### **Climate change**

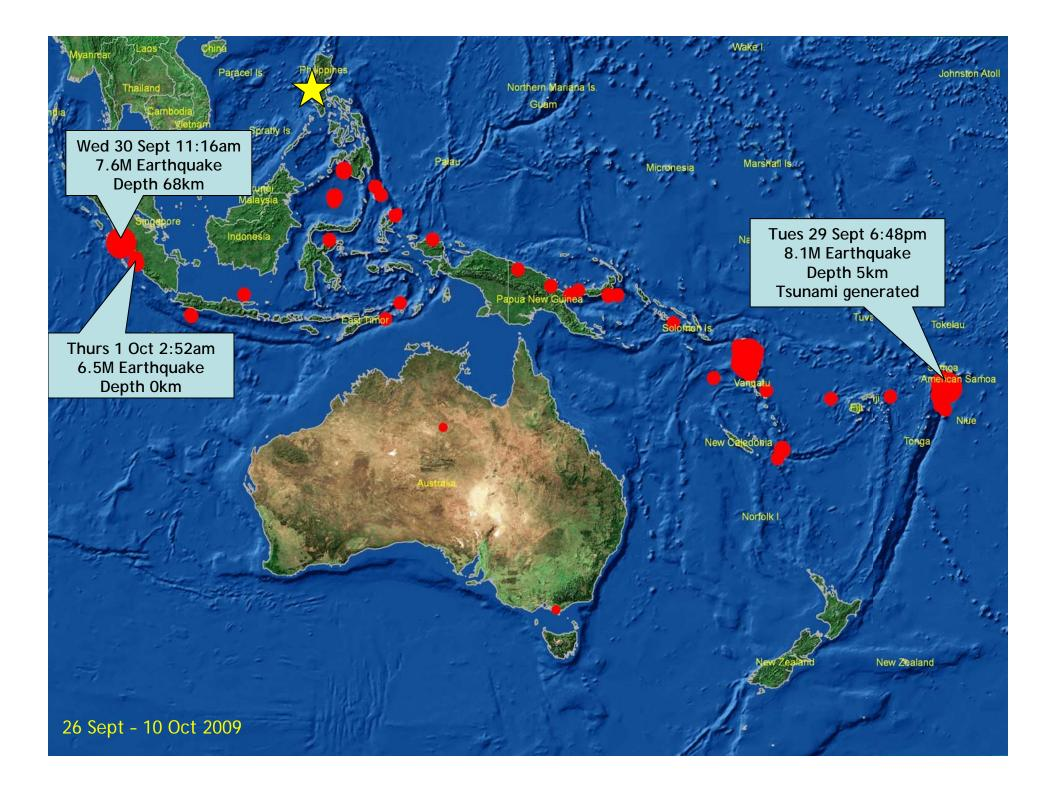


#### Asia-Pacific context... summary

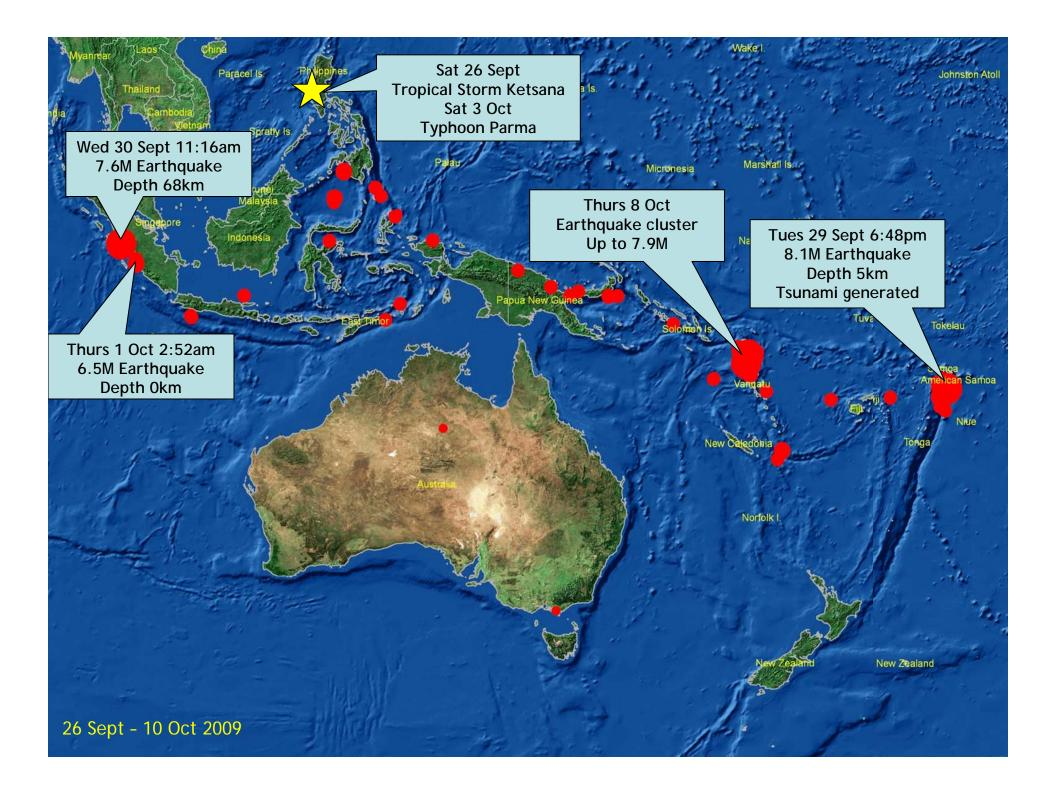
- Region frequently subjected to many natural hazards
- Population and urbanisation is growing
- Development unplanned and in the most vulnerable regions
- Disasters are common. Many countries affected by multiple hazards
- Countries with high population densities at high risk
- Mega-disasters have happened...and will continue
- Disaster risk reduction is an emerging priority, and recognised by national leaders
- The effects of climate change is an unknown variable.
- More detailed analyses are being undertaken













#### The issue...

Geo-information technologies have a vital role to play in disaster risk reduction and climate change adaptation

We are the geo-information experts What do we know about DRR?

#### UNRCC background

Governments of Member States stimulate surveying and mapping of their national territories

Include application of modern technology in surveying and mapping in developing countries, GIS for application in basic mapping and applied mapping such as mapping for statistics, population census, environmental protection, tourism, land use, and cadastral registration; legal aspects in map production; and toponymy

This is about providing fundamental data

#### **PCGIAP Statutes**

Cooperate in the development of a regional geographic information infrastructure

To define the nature of a regional geographic information infrastructure that each country in the region can contribute to in order to meet regional and global mapping and GIS requirements

This is about making data and information available to a wider community

## 17<sup>th</sup> UNRCC-AP, Bangkok Sept 2006: Resolution 1

1. Geo-information for mitigating large scale disasters

"make more effective and efficient use of geoinformation by decision makers for disaster monitoring, assessment and management"

"realization of improved environmental and sustainable development decision making"

*"apply best practices in the development of appropriate geo-databases and applications"* 

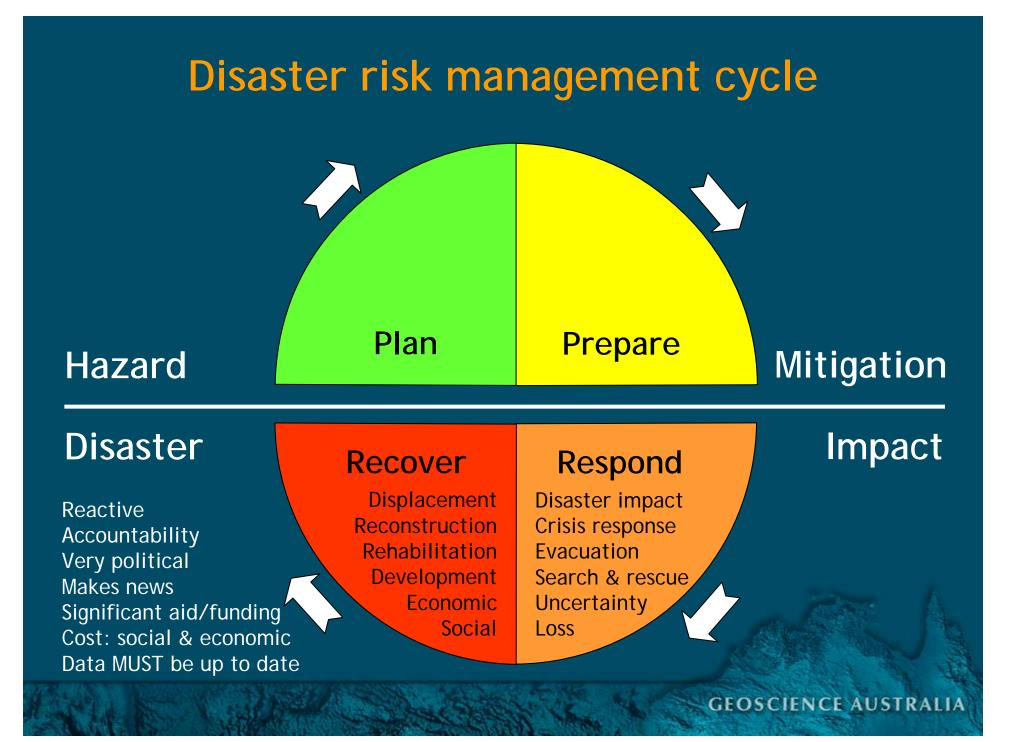
This is getting into delivery of data and information to support risk management

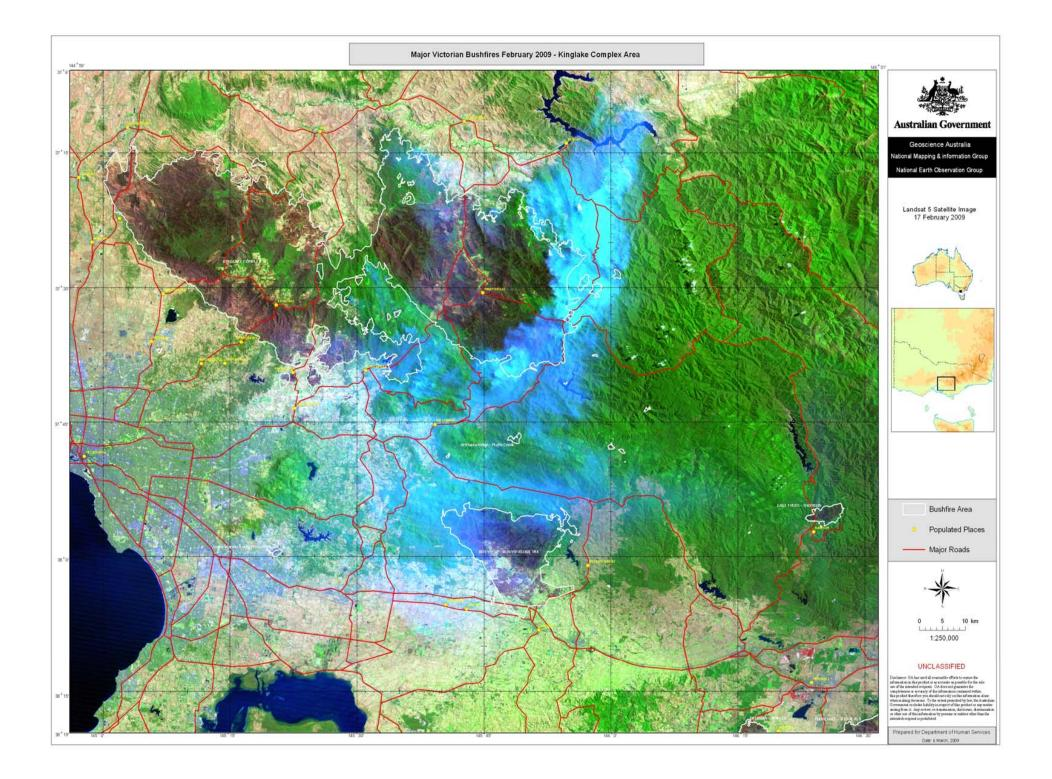
## **Risk methodology**



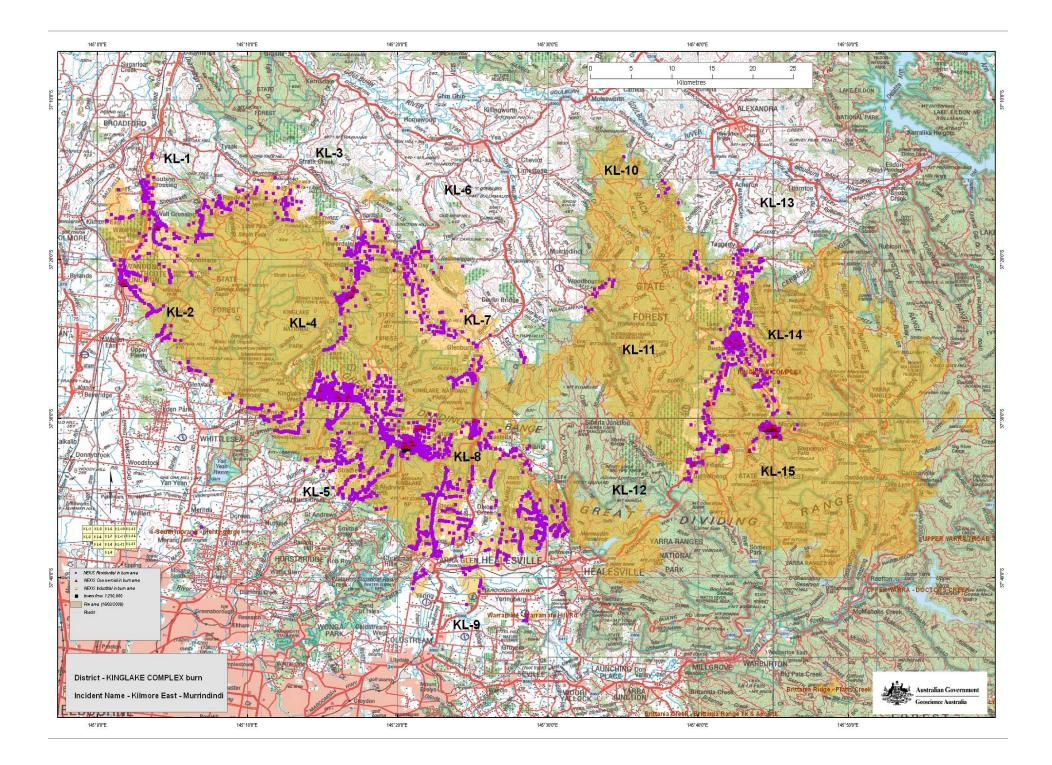
## Disaster risk management cycle



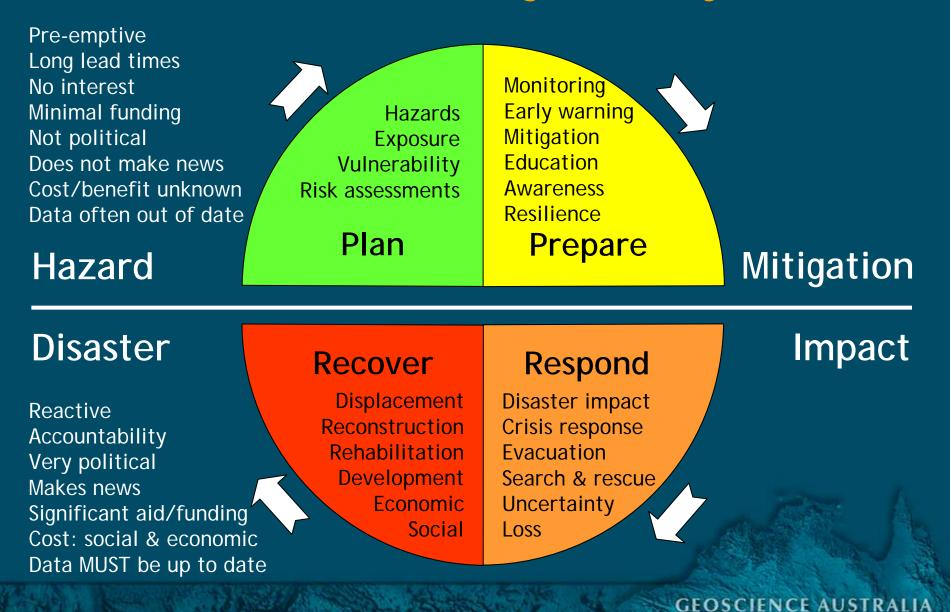








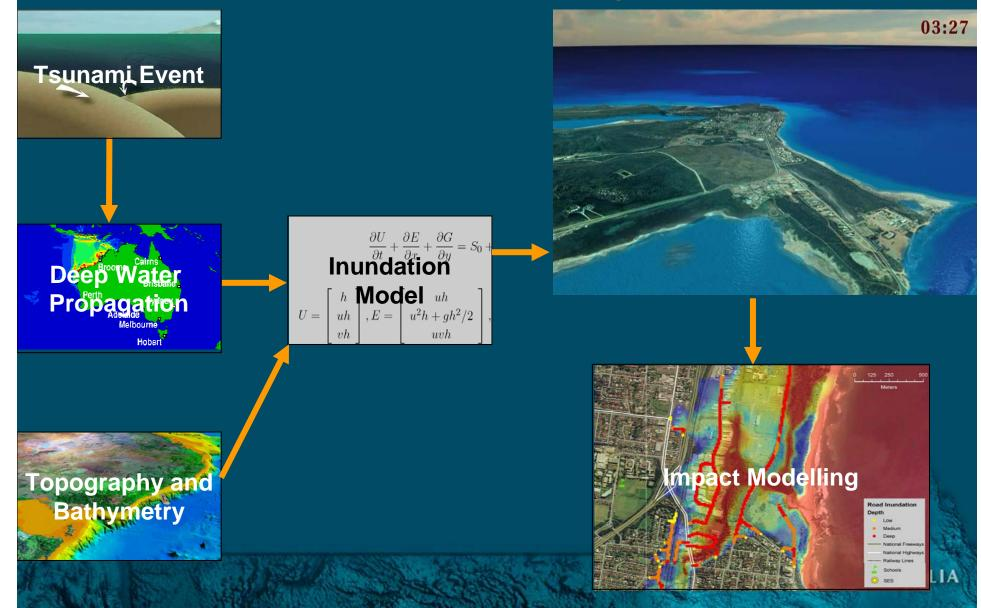
### Disaster risk management cycle



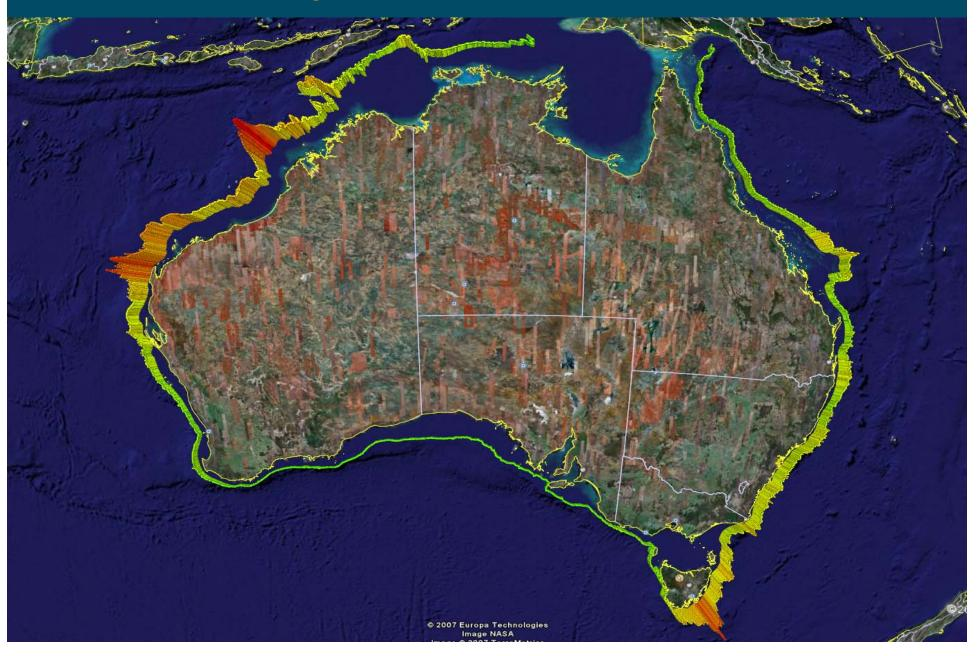
# Australian Tsunami Warning System



## Tsunami impact modelling



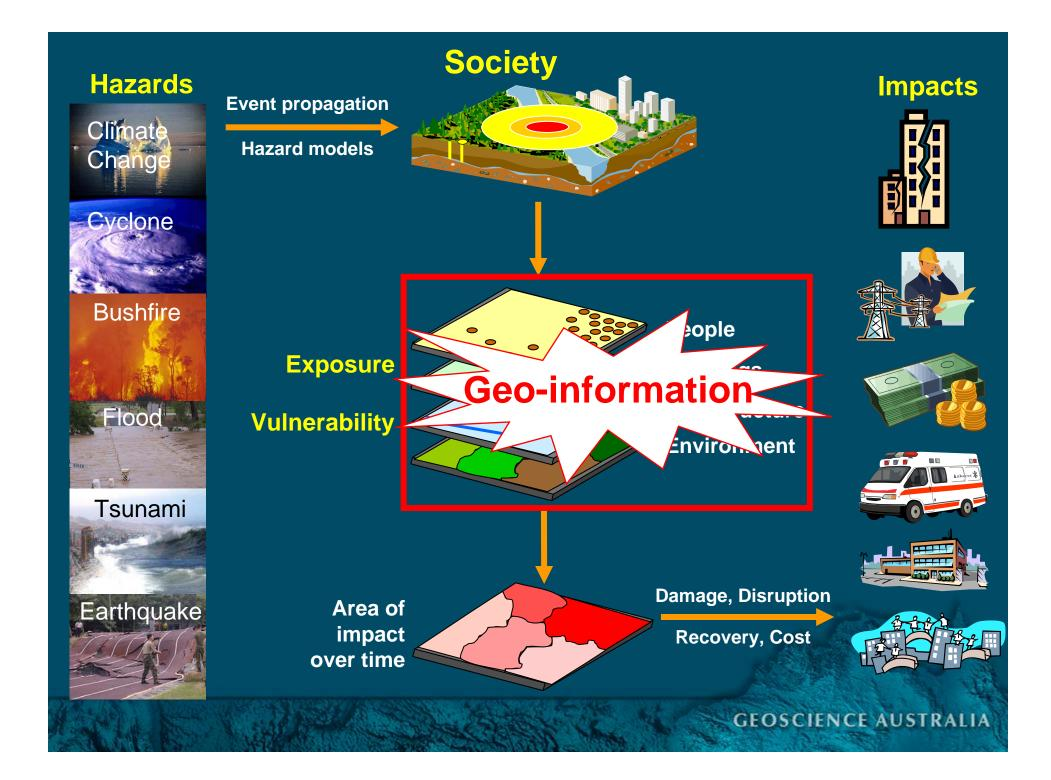
# Australian probabilistic tsunami hazard




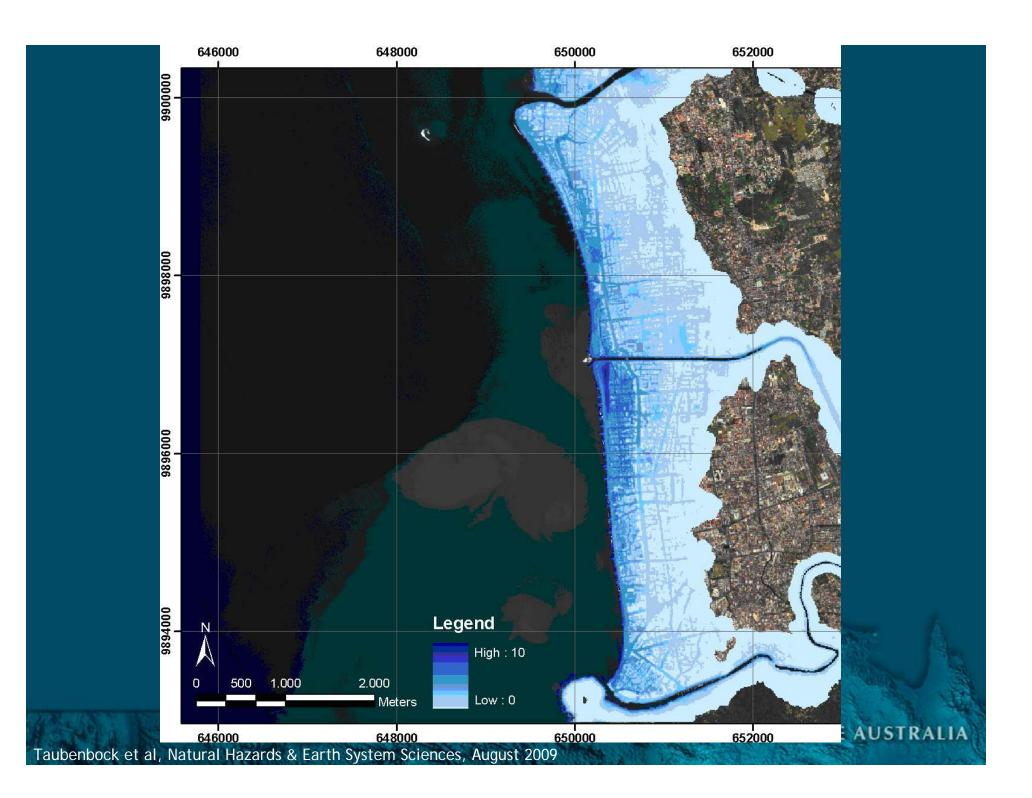
#### The issue...

Geo-information technologies have a vital role to play in disaster risk reduction and climate change adaptation

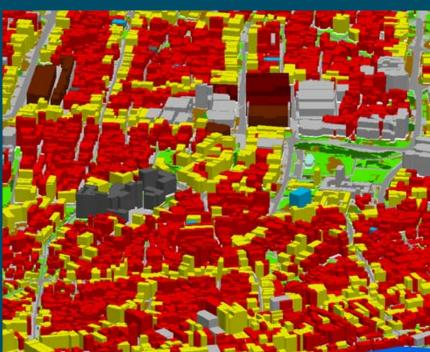
We are the geo-information experts What do we know about DRR? What geo-information is needed?









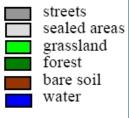


#### Legend

#### Buildings - land use


- residential
  - mixed usage / harbour
- hotel
  - market / shopping mall industry
  - commercial use / offices
  - university / school
- mosque
  - hospital

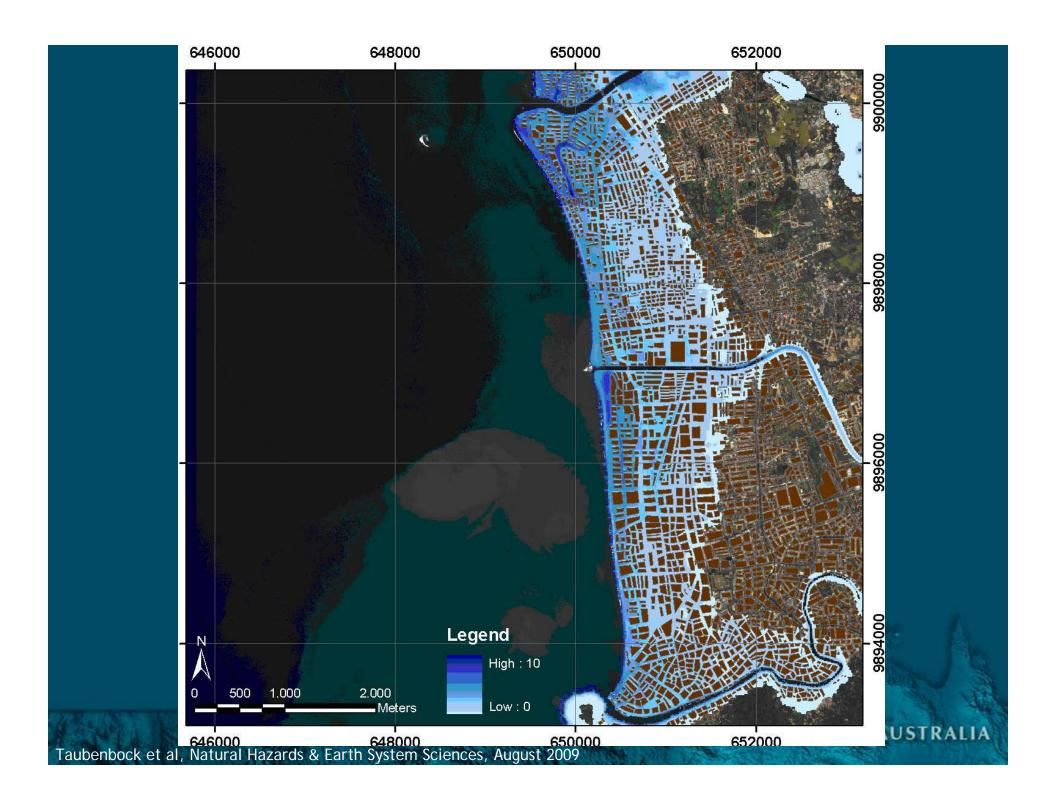


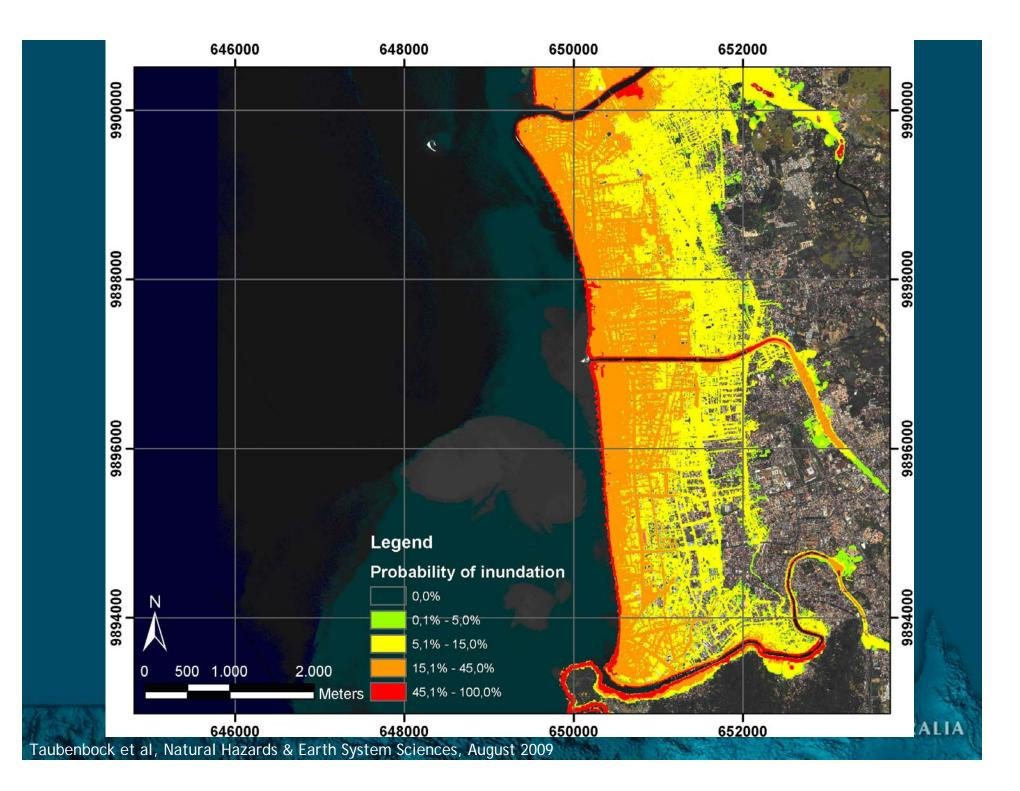


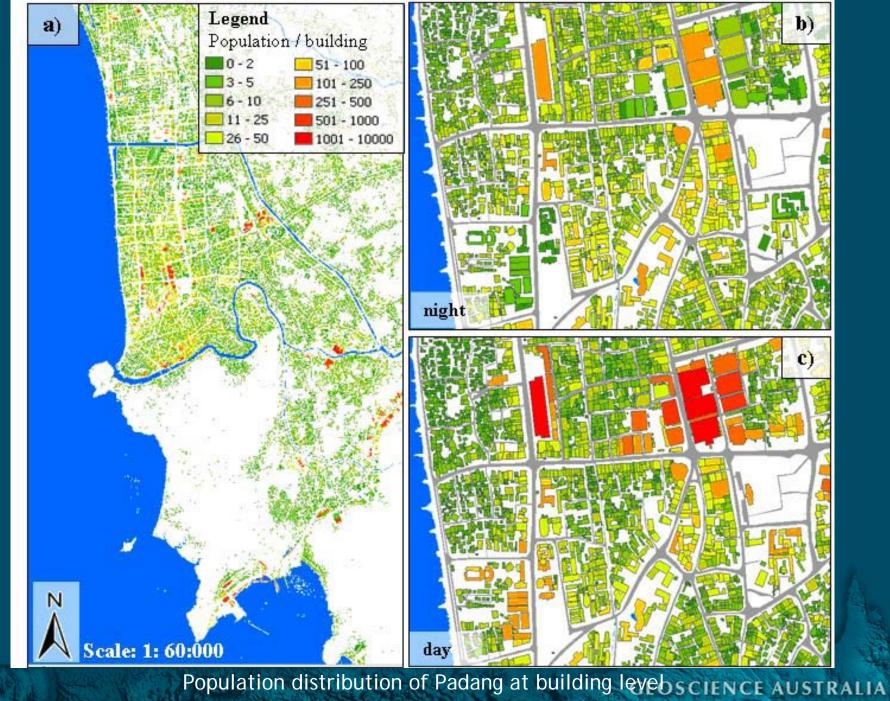
City model of Padang, Indonesia derived from high resolution satellite data and DEM GEOSCIENCE AUSTRALIA

Taubenbock et al, Natural Hazards & Earth System Sciences, August 2009









Taubenbock et al, Natural Hazards & Earth System Sciences, August 2009



Evacuation sequence: 1min, 20min, 40min. Evacuation time increases as colour moves from green to yellow to red

**GEOSCIENCE AUSTRALIA** 

Taubenbock et al, Natural Hazards & Earth System Sciences, August 2009



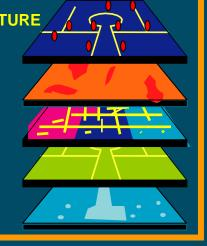
#### **Spatial Data Infrastructures**

FUNDAMENTAL Imagery Topography Bathymetry Roads Cadastre Addresses Census Demography Admin. Bdys.





INFRASTRUCTURE Electricity Gas Telecoms Water Transport Health Broadcasting Banking Industry



AUSTRALIA

#### **Disaster Risk Reduction**

Scenarios Event models Impact analysis Exposure Vulnerability Hazard maps Social profilesOEconomic lossIRisk assessmentsO

Casualties Fatalities Cost

#### The issue...

Geo-information technologies have a vital role to play in disaster risk reduction and climate change adaptation

We are the geo-information experts What do we know about DRR? What geo-information is needed? What can we do about it?

#### Geo-information technologies... summary

- Natural hazards, now being influenced by climate change, interact with geography and human demography in creating disasters
- Understanding the hazards, exposure and vulnerability is critical to managing the level and duration of impacts
- Fundamental geo-information must be captured, integrated and made available SDI, but this is just the start
- National exposure databases, combined with appropriate modelling and analysis techniques, contribute significantly to decision-making
- Appropriate education and awareness tools are vital to building capacity and capability

Focus on "the transparent and ubiquitous use of spatial data (SDI) particularly on applications such as regional disaster mitigation and reduction objectives, including addressing issues of data availability, needs, modelling and delivery of 'fit for purpose' data and information"

**GEOSCIENCE AUSTRALIA** 

#### Geo-information technologies... directions

- Many organisations and governments have major investments in spatial data. Important to establish an interoperability framework that allows the existing SDI to be leveraged by actors for purposes beyond mapping
- Requires agreed and established data access policy and protocols
- Establishment of an authoritative data catalogue service would increase the effectiveness of spatial capability by improving the access, coordination, quality, usage and understanding of data and data services available for emergency management
- Business as usual and crisis management operational arrangements, for the sharing of spatial information in a timely manner, must be fully defined and agreed
- Geo-information tools are critical for incident management and crisis coordination. However, there is a recognised requirement for senior decision makers to be made aware of the benefits of this technology, what can be provided and by whom

**GEOSCIENCE AUSTRALIA** 

Thank you...

# Greg Scott Greg.Scott@ga.gov.au

